

6 Ordinary Business

6.1 Town Planning Reports

6.1.1 Amendment C273 – Infrastructure Contributions Plan for Pakenham South Employment PSP

Responsible GM: Lili Rosic Author: Mir Faruque

Recommendation(s)

That Council

- 1. Adopt the Pakenham South Employment Infrastructure Contributions Plan (ICP) for the Pakenham South Employment Precinct Structure Plan;
- 2. Authorise officers to submit the Amendment C273 to the Minister for Planning, in accordance with section 20(A) of the *Planning and Environment Act 1987* (Prescribed Amendment);
- 3. Authorise officers to finalise the Amendment documentation in accordance with Council's resolution including any administrative or formatting changes to the amendment documentation and mapping required to give effect to Council's resolution; and
- 4. Authorise officers to advise the landowners of the Pakenham South Employment PSP area of the Council resolution.

Attachments

- 1. Attachment 1 Pakenham South Employment ICP MAY 2023 [6.1.1.1 32 pages]
- 2. Attachment 2 Am C 273 card Explanatory Report [6.1.1.2 2 pages]

Attachment 1: Pakenham South Employment ICP May 2023 Attachment 2: Amendment C273card Explanatory Report

Executive Summary

The purpose of this report is for Council to consider the Pakenham South Employment Infrastructure Contributions Plan (ICP) to fund the identified future infrastructure within the Pakenham South Employment PSP and request the Minister for planning to approve the Amendment C273. The Amendment C273 will incorporate the Pakenham South Employment Infrastructure Contributions Plan into the Cardinia Planning Scheme and make related changes.

The ICP is a statutory document that needs to be incorporated into the planning scheme and is prepared in accordance with Section 46 of the Planning and Environment Act 1987, Ministerial Direction on The Preparation and Content of Infrastructure Contributions Plans and Ministerial Reporting Requirements for Infrastructure Contributions Plans and Infrastructure Contributions Plan Guidelines, November 2019.

Council adopted the Amendment C265 to the Cardinia Planning Scheme on 19 July 2021 which seeks to incorporate the Pakenham South Employment Precinct Structure Plan (PSP) into the Cardinia Planning Scheme and make a number of related changes. The Amendment was submitted to the Department of Transport and Planning (then DELWP) for the Minister's consideration on 27 October 2021. No decision has been made on the Amendment C265 as it



is anticipated that a decision will be made on Amendment C265, once Amendment C273 is submitted to the Minister, for consideration together.

Once approved by the Minister for Planning, the Pakenham South Employment Precinct Structure Plan will create approximately 3,500 job opportunities and sets the vision for how the land should be developed to ensure a high standard of urban design and amenity.

Background

The Pakenham South Employment Precinct forms part of the Pakenham/Officer State Significant Industrial Precincts. The PSP and ICP land is located directly south of the Industrial South East Business Park and south west of the Livestock Exchange.

The precinct is bound by:

- Greenhills Road to the north;
- Healesville-Koo Wee Rup Road to the east;
- · Green Wedge land to the south; and
- McGregor Road to the west.



Figure 1: Location of the PSP and ICP area identified with purple dashed line

The Pakenham South Employment PSP and ICP has been prepared to facilitate the development of approximately 185 hectares of employment land within a State Significant Industrial Precinct as indentified in *Plan Melbourne 2017-2050* and the *Melbourne Industrial and Commercial Land Use Plan (2020)*. The PSP seeks to provide approximately 3,500 job opportunities and sets the vision for how the land should be developed to ensure a high standard of urban design and amenity.

Pakenham South Employment PSP Infrastructure Contributions Plan

The purpose of the ICP is to provide a contribution towards provision of infrastructure within the PSP. An ICP can impose infrastructure contributions on the development land to fund the



provision of infrastructure in the ICP plan area or outside of the plan area, if it is essential to, and there is demonstrated need generated by the development of land in the ICP plan area.

An Infrastructure Contributions Plan (ICP) contributes to the basic transport and community infrastructure needs of new communities, up to a specified cap. ICPs are developed alongside a Precinct Structure Plan (PSP).

The key features of the Pakenham South Employment ICP are:

- Applies a standard levy rate to collect a contribution for infrastructure and public land.
- The total levy to be collected and paid by the ICP towards infrastructure projects is \$21,870,059.
- The total land required for public purpose land is 8.03 hectares (\$4,573,162 in land equalisation amounts to be paid).

See 'Financial and Resource Implications' section below for further details.

Amendment C273

The Amendment C273 requests the Minister for Planning to approve the Amendment under 20(A) of the *Planning and Environment Act 1987* (Prescribed Amendment) which will incorporate the Pakenham South Employment Infrastructure Contributions Plan into the Cardinia Planning Scheme and make related changes.

No public consultation is required under the Act to consider the Pakenham South Employment Infrastructure Contributions Plan as it is a Prescribed Amendment.

<u>Amendment C265 - Pakenham South Employment PSP</u>

At the General Council Meeting 16 March 2020, Council resolved to seek authorisation from the Minister for Planning under Section 8A(2) of the Planning and Environment Act 1987, to prepare Amendment C265card to the Cardinia Planning Scheme. Amendment C265 was exhibited for a period of six weeks from 15 October 2020 to the 26 November 2020. At the General Council Meeting 15 February 2021, Council resolved to refer the submissions to an independent Planning Panel.

A Planning Panel hearing was held on the 12 and 13 April 2021 and considered all submissions and Council's response to the submissions. The Panel provided their report to Council and recommended Amendment C265 be adopted as exhibited with changes recommended by the Panel. Council adopted the Amendment C265 to the Cardinia Planning Scheme accepting all changes recommended by the Panel on 19 July 2021 and submitted to the Department of Transport and Planning (then DELWP) for the Minister's consideration on 27 October 2021.

The Vision

Together Pakenham South Employment PSP and ICP will guide and deliver approximately 185 hectares of new industrial development and describe how land is expected to be developed, what natural assets must be protected, where services are planned, and the financial contribution landowners/developers will make towards the cost of infrastructure projects within the precinct.

The PSP will provide opportunities for industries to operate in a defined employment hub, appropriately located away from sensitive residential areas. Businesses requiring larger lots and buffer distances will be attracted to the precinct with its limited environmental and topographical issues and accessibility to infrastructure, nearby services and freight connections.



A diverse mix of industrial, manufacturing, warehouses and commercial jobs within the precinct will enable residents living in Cardinia and its surrounds the opportunity to work closer to home and reduce commute times. The PSP area will include the following facilities to make it more vibrant:

- A local convenience centre with adjacent open space
- Local parks
- Shared path network
- · Access to public transport and bus capable roads throughout

Policy Implications

The PSP aligns with key Commonwealth, State, and local policies as they relate to the planning of an employment PSP.

Plan Melbourne 2017 - 2050 Melbourne Metropolitan Planning Strategy

The relevant directions and policies of Plan Melbourne are as follows:

- Direction 1.1 Create a city structure that strengthens Melbourne's competitiveness for jobs and investment.
- Policy 1.1.6 Plan for industrial land in the right locations to support employment and investment opportunities.
- Direction 1.2 Improve access to jobs across Melbourne and closer to where people live.
- Policy 1.2.2 Facilitate investment in Melbourne's outer areas to increase local access to employment.

Cardinia Shire Liveability Plan 2017 - 2029 (reviewed in 2021)

In particular, it aligns with the following policies:

- Employment to increase participation in local employment.
- Environment and Open Space Plan and construct accessible pedestrian and cycling routes which link education, employment and residential areas with public transport, activity centres and public open space.

Cardinia Planning Scheme

- Clause 11.02-2S Structure planning to facilitate the orderly development of urban
- Areas.
- Clause 11.03-2S Growth areas Develop precinct structure plans consistent with the Precinct Structure Planning Guidelines (Victorian Planning Authority, 2021) approved by the Minister for Planning to provide for local employment and business activity.
- Clause 17.01-1S Diversified economy: Protect and strengthen existing and planned employment areas and plan for new employment areas.
- Clause 17.03-1S Industrial land supply to ensure availability of land for industry.
- Clause 17.03-3S State significant industrial land to protect industrial land of state significance.
- Clause 21.03-2 Urban growth area to create a functional, attractive, safe and sustainable urban environment for the existing and future community of the Urban Growth Area.
- Clause 21.04-1 Employment to develop diverse local employment opportunities to meet the needs of a growing residential population

The ICP document is also informed by:

- Council adopted Pakenham South Employment Precinct Structure Plan.
- Ministerial Direction on The Preparation and Content of Infrastructure Contributions
 Plans and Ministerial Reporting Requirements for Infrastructure Contributions Plans.



Infrastructure Contributions Plan Guidelines, November 2019.

Relevance to Council Plan

2.1 We support the creation of liveable spaces and places

2.1.1 Advocate, plan for and deliver accessible community infrastructure and services that address community need.

4.1 We support our productive land and employment land to grow local industries

4.1.2 Plan for sustainable employment precincts to entice new industries to the region and support new business.

5.1 We practise responsible leadership

5.1.2 Manage our finances responsibly and leave a positive legacy for future generations.

Climate Emergency Consideration

The future implementation and development of the PSP and ICP is guided by the following objective within the PSP:

 Prepare for the impacts of climate change by encouraging resilient, environmentally sustainable design and development across the precinct.

Consultation/Communication

Amendment C265 was placed on exhibition for a period of six weeks from 15 October 2020 - 26 November 2020. A total of thirteen submissions were received during the exhibition period.

Council considered all submissions at its meeting on 15 February 2021 and in response to submissions, Council resolved to refer all submissions for consideration to an Independent Planning Panel appointed by the Minister for Planning in accordance with section 23 of the Planning and Environment Act 1987.

No public consultation is required under the Act to consider the Pakenham South Employment Infrastructure Contributions Plan as it is a Prescribed Amendment.

Planning Panel Hearing and Report

The Panel Hearing was held online on 12 and 13 April 2021. Council received the Panel Report on 12 May 2021, and DELWP made it public on 20 May 2021. Council adopted the Amendment C265 accepting all changes recommended by the Panel at the 19 July 2021 Council Meeting and informed all the submitters of the Council's resolution.

No public consultation is required under the Act to consider the Pakenham South Employment Infrastructure Contributions Plan as it is a Prescribed Amendment.



Although public consultation is not required to prepare the ICP, Council officers have informed the landowners about the process and have emailed the landowners and their representatives with regular project updates.

Financial and Resource Implications

The costs associated with the Amendment are funded by Council and the project is accounted for in the Growth Area Planning budget for 2022-2023.

The cost of local infrastructure for the Pakenham South Employment Precinct Structure Plan will be facilitated through the Infrastructure Contributions Plan (ICP).

ICP Standard Levy Rates and transfer upfront

An ICP sets out the monetary amount that developers must pay for construction of transport and community infrastructure as well as the land that must be provided for infrastructure, at the time of development. The legislation sets out allowable items and establishes caps for expenditure, limiting the discretion planning authorities have in funding infrastructure items.

A standard levy is a pre-determined monetary rate set by the Minister for Planning through the Ministerial Direction. The standard levy is designed to provide a fair and reasonable budget for funding the infrastructure that is basic and essential for new urban development. The Ministerial Direction may specify different standard levy rates for different development settings and for different classes of development. The Ministerial Direction will also specify how the amount of standard levy to be paid is to be determined.

The standard levy rates for the Metropolitan Greenfield Growth Areas development settings are indexed on 1 July each year in accordance with the indexation method specified in the Ministerial Direction.

The present State Government Standard Levy rates for contributions for constructions projects are shown in following table.

Rates for Standard Levies for 2022-23 indexed rates

Class of Development Community and Recreation Construction		Transport Construction	Total Standard Levy Rate
All amounts in \$ per net	developable hectare		
Residential development	\$94,308	\$129,862	\$224,170
Commercial and residential development	\$ 0	\$129,862	\$129,862

The total levy to be collected and paid by the ICP towards infrastructure construction projects is \$21,870,059 for Pakenham South Employment PSP area.

Conclusion

The ICP is a statutory document that needs to be incorporated into the planning scheme and is prepared in accordance with Section 46 of the Planning and Environment Act 1987,



Ministerial Direction on The Preparation and Content of Infrastructure Contributions Plans and Ministerial Reporting Requirements for Infrastructure Contributions Plans and Infrastructure Contributions Plan Guidelines, November 2019.

It is recommended that Council adopt the Infrastructure Contributions Plan (ICP) for the Pakenham South Employment Precinct Structure Plan and submit Amendment C273 to the Minister for Planning, in accordance with section 20(A) of the *Planning and Environment Act* 1987 (Prescribed Amendment).

Pakenham South Employment



Infrastructure Contributions Plan

May 2023

Prepared by: Cardinia Shire Council in collaboration with the Victorian Planning Authority

Published © Cardinia Shire Council (ABN: 32 210 906 807)

20 Siding Avenue, Officer Victoria 3809

PO Box 7, Pakenham Victoria 3810 (DX81006)

Phone: 1300 787 624

Email: mail@cardinia.vic.gov.au Web: www.cardinia.vic.gov.au

Document Control	
Report Title	Pakenham South Employment Infrastructure Contributions Plan
Business Unit	Planning Strategy and Urban Design
Document Version Control	May 2023

Acknowledgement of Country

Cardinia Shire Council recognises and values the Boonwurrung Bunurong and Wurundjeri tribes as the original inhabitants of the land that makes up Cardinia Shire. Cardinia Shire's name is derived from the Boonwurrung or Wadawurrung word 'Kar-din-yarr', meaning 'look to the rising sun' or 'close to the sunrise'. Council's logo, which includes a motif of the rising sun, reflects this meaning. Cardinia Shire Council acknowledges the right of Aboriginal, and indeed all Australians, to live according to their values and customs, subject to the law. Council is committed to developing and strengthening relationships through reconciliation. Council supports the reconciliation process, which promotes mutual respect and understanding of the Aboriginal peoples and of all ethnic groups and their history and culture in our community.

Ordinary Council Meeting 15 May 2023

CONTENTS

1	Sur	mmary	1
1	.1	Monetary Component	1
1	.2	Land Component	1
2	Intr	roduction	4
2	.1	Document Structure	4
2	.2	Planning and Environment Act 1987	5
2	.3	Strategic Planning & Justification	5
2	.4	TimeFrame & Review Period	5
2	.5	Area to Which This Infrastructure Contribution Plan Applies (ICP Plan Area)	5
3	Мо	netary Component Project Identification	7
3	.1	Cost Apportionment & Related Infrastructure Agreements	7
3	.2	Transport Construction Projects	7
3	.3	Project Staging	g
4	Pul	blic Purpose Land Provision	11
4	.1	Inner and Outer Public Purpose Land	11
4	.2	Land Component	13
5	Coi	ntributions & Administration	16
5	.1	Collecting Agency	16
5	.2	Development Agency	16

	5.3	Net developable area
	5.4	Contribution Land
	5.5	Levy rates and classes of development
	5.6	Estimated value of public purpose land
	5.7	Payment of Contributions
	5.8	Payment of Land Credit Amounts
	5.9	Development exempt from contributions
	5.10	Works in kind
	5.11	works in kind reimbursement
	5.12	Funds Administration
	5.13	Annual Indexation of standard levy rates19
	5.14	adjustment of land credit land amounts
	5.15	adjustment of land equalisation amounts
6	App	endix 1 Definitions20
7	App	endix 2 Land21

PLANS

Plan 1 ICP Plan Area and Classes of Development	3
Plan 2 Standard Levy Transport Construction Projects	6
Plan 3 Public Purposes Land	. 10
Plan 4 Land Use Budget	22

TABLES

Table 1 Monetary Component ICP Levy Summary	1
Table 2 ICP Land Contribution Percentage	1
Table 3 Land Credit and Equalisation Amounts	2
Table 4 Development Classes & Areas	5
Table 5 Standard Levy Transport Construction Projects	8
Table 6 Inner public purpose land	11
Table 7 Public Purposes Land Summary	13
Table 8 ICP Land Equalisation Rate	
Table 9 Public Purpose Land Credit & Equalisation Amount	15
Table 10 Classes of Development & Standard Levy Rates	
Table 11 Indices	
Table 12 Summary Land Use Budget	23
Table 13 Parcel Specific Land Use Budget	24

19

Ordinary Council Meeting 15 May 2023

1 SUMMARY

1.1 MONETARY COMPONENT

The following table summarises the monetary component of the infrastructure contribution imposed under this Infrastructure Contributions Plan (ICP) for each class of development.

The monetary component consists of a:

 standard levy that is calculated by multiplying the net developable area (NDA) by the standard levy rate.

Details of the infrastructure construction projects that will be funded by the monetary component and their apportionment are provided in Section 3 of this ICP.

Details of the standard levy rates are provided in Section 5 of this ICP.

Table 1 Monetary Component ICP Levy Summary

CLASS OF DEVELOPMENT	NET DEVELOPABLE AREA (HECTARES)	LEVY RATE	TOTAL LEVY TO BE PAID
STANDARD LEVY			
Commercial and Industrial	168.41	\$129,862.00	\$21,870,059
Total	168.41		\$21,870,059

Note: Discrepancy in numbers due to rounding of decimal point. Table 13 takes precedence.

1.2 LAND COMPONENT

The following table specifies the ICP land contribution percentage for each class of development.

The ICP land contribution percentage for a class of development is calculated by dividing the total area of public purpose land specified in this ICP that is attributable to that class of development by the total area of the contribution land in the ICP plan area of this ICP in that class of development.

Details of the public purposes that this land will be used and developed for, is specified in Section 4 of this ICP.

Table 2 ICP Land Contribution Percentage

Class of development	ICP land contribution percentage	
Commercial and industrial	4.77%	

The land component of the infrastructure contribution in relation to a parcel of land in the ICP plan area is:

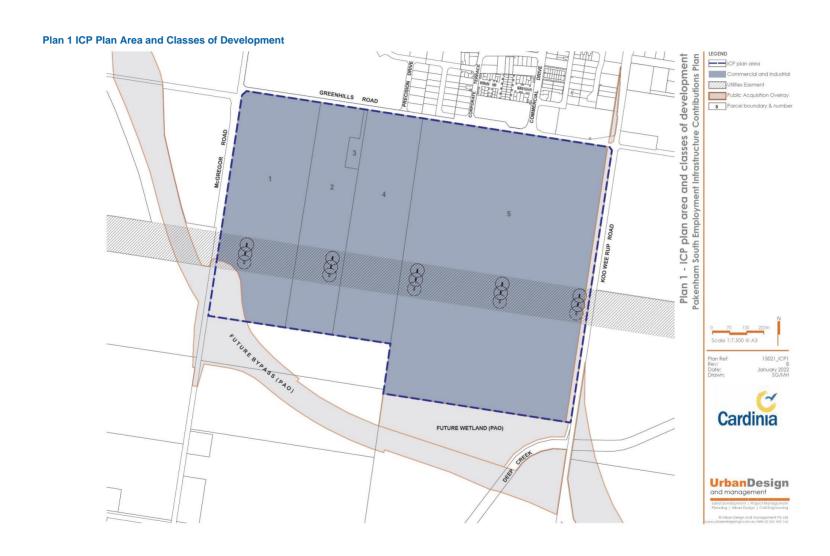
- any inner public purpose land that forms part of the parcel of land; and
- any land equalisation amount in relation to the parcel of land.

Table 3 specifies for each parcel of land in the ICP plan area:

- the area of inner public purpose land to be provided by the parcel
- land credit amount or the land equalisation amount in relation to the parcel; and
- outer land attributable to this ICP.

Table 3 Land Credit and Equalisation Amounts

PARCEL ID	INNER PUBLIC PURPOSE LAND (HA)	LAND CREDIT AMOUNT (TOTAL \$)	LAND EQUALISATION AMOUNT (TOTAL \$)	LAND EQUALISATION AMOUNT (\$ PER NDHA)
1	1.7900	\$1,636,465.06	\$0.00	\$0.00
2	1.5400	\$2,936,697.06	\$0.00	\$0.00
3	0.0300	\$0.00	\$70,466.58	\$72,645.96
4	0.6900	\$0.00	\$2,100,402.57	\$85,278.22
5	3.9800	\$0.00	\$2,402,292.96	\$25,263.36
TOTALS PSP Pakenham South Employment	8.0300	\$4,573,162.12	\$4,573,162.12	\$0.00



PAKENHAM SOUTH EMPLOYMENT – INFRASTRUCTURE CONTRIBUTIONS PLAN MAY 2023

2 INTRODUCTION

The Pakenham South Employment Infrastructure Contributions Plan (the 'ICP') has been prepared by Cardinia Shire Council with the assistance of Victorian Planning Authority (VPA), service authorities and other stakeholders.

This ICP has been incorporated in the Cardinia Planning Scheme for the purposes of imposing infrastructure contributions on development proponents to contribute to the provision of works, services or facilities and the provision of land for public purposes.


The infrastructure contribution imposed under this ICP in relation to the development of land in the ICP plan area consists of a monetary component and a land component.

The ICP:

- Establishes the statutory mechanism for development proponents to make a monetary contribution towards the cost of infrastructure projects identified in Pakenham South Employment Precinct Structure Plan (PSP);
- Establishes the statutory mechanism for development proponents to provide land to be used and developed for the public purposes identified in the Pakenham South Employment PSP;
- Lists the individual infrastructure projects identified in the Pakenham South Employment PSP; and
- Has been prepared in accordance with Part 3AB of the Planning and Environment Act 1987, the Ministerial Direction on the Preparation and Content of Infrastructure Contributions Plans and the Infrastructure Contributions Plan Guidelines.

2.1 DOCUMENT STRUCTURE

This document comprises the sections described below.



2.2 PLANNING AND ENVIRONMENT ACT 1987

This ICP has been prepared in accordance with Part 3AB of the *Planning and Environment Act 1987* (the Act), it is consistent with the Minister for Planning's *Ministerial Direction on the Preparation and Content of Infrastructure Contributions Plans* made under section 46GJ of the Act.

In accordance with section 46GG of the Act, this ICP has been incorporated in the Cardinia Planning Scheme for the purposes of imposing infrastructure contributions to fund the provision of works, services or facilities and the provision of land for public purposes. This ICP is implemented in the Cardinia Planning Scheme through Schedule 2 of Clause 45.11 to the Infrastructure Contributions Overlay and is an incorporated document under Clause 72.04 Incorporated Documents.

2.3 STRATEGIC PLANNING & JUSTIFICATION

This ICP has been prepared in conjunction with the Pakenham South Employment PSP.

The Pakenham South Employment PSP sets out the vision for how land should be developed, illustrates the future urban structure and describes the outcomes to be achieved by the future development. The PSP also identifies the infrastructure projects required as well as providing the rationale and justification for the infrastructure items. The background reports for the PSP provide an overview of the planning process for the Pakenham South Employment ICP area.

The PSP has confirmed:

- All road and intersection projects required to service the new community;
- The local parks required to service the new community;
- · The public purpose land required for the above; and
- The parcel specific land budget detailing the encumbrances, the Net Developable Area (NDA) and the contribution land.

2.4 TIMEFRAME & REVIEW PERIOD

This ICP adopts a long-term outlook for development. It takes into account planned future development in the area. This ICP commences on the date of incorporation into the Cardinia Planning Scheme. This ICP will end when development within the ICP area is complete, which is projected to be 20 years from the date of gazettal, or when this ICP is removed from the Cardinia Planning Scheme.

This ICP is expected to be reviewed and updated every five years (or more frequently if required). This review may result in minor changes or have no changes at all, alternatively this may require an amendment to the Cardinia Planning Scheme to replace this document with an alternative, revised document.

2.5 AREA TO WHICH THIS INFRASTRUCTURE CONTRIBUTION PLAN APPLIES (ICP PLAN AREA)

This ICP applies to 184.68 total gross hectares of land as shown in Plan 1, this is the ICP plan area.

The class of development of land in relation to which an infrastructure contribution is to be imposed under this plan is 'commercial and industrial'.

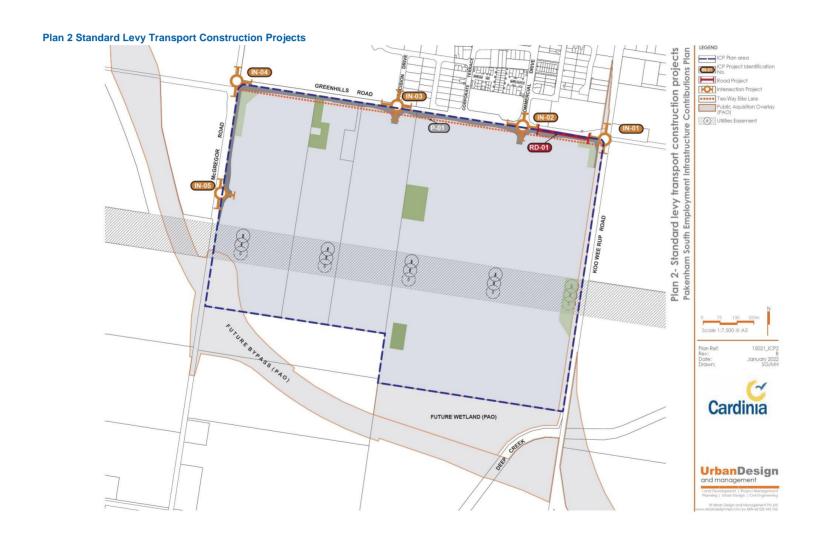
The class of development is identified in Plan 1, the Net Developable Area (NDA) and contribution land is summarised in Table 4.

Table 4 Development Classes & Areas

CLASS OF DEVELOPMENT	NET DEVELOPABLE AREA (HECTARES)	CONTRIBUTION LAND (HECTARES)
Commercial and Industrial	168.41	12.79
Total for ICP plan area	168.41	12.79

Note: Discrepancy in numbers due to rounding of decimal point. Table 13 takes precedence.

The Monetary Component of the infrastructure contribution is payable on the net developable area. The Land Component of the infrastructure contribution is calculated based on the contribution land



PAKENHAM SOUTH EMPLOYMENT – INFRASTRUCTURE CONTRIBUTIONS PLAN MAY 2023

3 MONETARY COMPONENT PROJECT TDENTIFICATION

The strategic need for infrastructure included in this ICP has been determined, and been subject to consultation, as part of the preparation of the Pakenham South Employment PSP.

Items can only be included in an ICP if they are consistent with the Allowable Items listed in the *Ministerial Direction on the Preparation and Content of Infrastructure Contributions Plans*. Only items listed in this ICP can be contributed to by the monetary component (standard and supplementary levies) of the infrastructure contribution imposed under this ICP. Infrastructure not listed must be funded via other funding mechanisms.

The monetary component will contribute towards infrastructure projects of transport construction.

(refer to Plans 2 and 3 and Tables 5 and 6).

Tables 5 and 6 also include staging for when the infrastructure projects are expected to be delivered. The infrastructure projects have been identified as short (S), medium (M) and long (L) term stages:

Short (S): 0-5 years approx.

Medium (M): 5-10 years approx.

Long (L): 10 years and beyond

3.1 COST APPORTIONMENT & RELATED INFRASTRUCTURE AGREEMENTS

As per Table 5 no projects within the ICP have been identified for apportionment external to the ICP area.

3.2 TRANSPORT CONSTRUCTION PROJECTS

The transport construction projects included in this ICP are based on the transport network depicted in Plan 2, as identified by the Pakenham South Employment PSP.

The transport construction projects contributed to by the monetary component of this ICP are listed in the following tables.

Table 5 describes the transport construction projects contributed to by the standard levy, the expected staging, the apportionment to this ICP, any external funding source(s) for items not fully apportioned to this ICP, the total estimated cost and the estimated cost per net developable hectare.

Table 5 Standard Levy Transport Construction Projects

ICP PROJECT NUMBER	PROJECT TITLE & PROJECT DESCRIPTION	STAGING	INTERNAL APPORTIONMENT	APPORTIONMENT FUNDING SOURCE		
Intersection Pro	Intersection Projects					
IN-01	Greenhills Road / Healesville-Koo Wee Rup Road intersection: Provision of land (ultimate) and construction of intersection (interim treatment). Major Roads Project Victoria delivering whole of intersection (excluding additional lane on Greenhills Road and south west left turn slip lane) ICP will deliver the left turn and slip lanes, additional southern carriageway in Greenhills Road and one right turn in to Greenhills Road (modification only) (interim treatment) (not delivered by MRPV)	S-M	75%	N/A		
IN-02	Greenhills Road / Commercial Drive intersection: Provision of land (ultimate treatment) and construction of 4 leg roundabout at existing T intersection	S	100%	N/A		
IN-03	Greenhills Road / North- South Road intersection: Provision of land (ultimate treatment) and construction of 4 leg roundabout (interim treatment)	М	100%	N/A		
IN-04	Greenhills Road / McGregor Road signalised T intersection (interim treatment): Provision of land (ultimate treatment) and upgrade of intersection to signalised T intersection (interim treatment)	S-M	100%	N/A		
IN-05	McGregor Road / East West Road intersection: Provision of land (ultimate treatment) and construction of roundabout to ultimate standard	L	100%	N/A		

RD-01	Greenhills Road from Commercial Drive to Healesville-Koo Wee Rup Road (between intersection extents): Construction of second carriageway within 34 metre road reserve south of existing carriageway, between Commercial Drive and Healesville-Koo Wee Rup Road	S-M	100%	N/A
P-01	Construction of Greenhills Road two way bike lane (between intersection extents): Construction of two-way bike lane on south side of ultimate second carriageway of Greenhills Road	M	100%	N/A

3.3 PROJECT STAGING

The expected staging of each infrastructure construction item is set out in Tables 5 and 6 and is based on information available at the time that the ICP was prepared. The Collecting and Development Agencies will monitor and assess the required timing for infrastructure projects and have regard to strategic resource plans, the development of the PSP and areas external to the ICP.

The Collecting and Development Agencies may consider alternative staging where:

- Infrastructure is to be constructed / provided by development proponents as works in kind, as agreed by the Collecting Agency;
- Transport network priorities require the delivery of works or provision of public purpose land to facilitate broader road network connections; and
- Community needs determine a change to the delivery of works or provision of public purpose land for community facilities or open space.

All items in this ICP will be provided as soon as is practicable and as soon as sufficient contributions are available, consistent with this ICP and acknowledging the Development Agency's capacity to provide the balance of funds not collected by this ICP.

28



4 PUBLIC PURPOSE LAND PROVISION

The public purpose land included in this ICP has been determined, and been subject to consultation, as part of the preparation of the Pakenham South Employment PSP.

Public purpose land specified in an ICP may only be used or developed for an allowable public purpose specified in Annexure 1 to the *Ministerial Direction on the Preparation and Content of Infrastructure Contributions Plans*. Public purpose land may be:

- . inner public purpose land (IPPL) land within the ICP plan area that is specified in the ICP as land to be set aside for public purposes; or
- outer public purpose land (OPPL) land outside of the ICP plan area that is specified in the ICP as land to be acquired for public purposes.

Only items listed in this ICP can be provided for by the land component of this ICP. Public purpose land not listed must be funded via other funding mechanisms.

4.1 INNER AND OUTER PUBLIC PURPOSE LAND

Plan 3 shows the location of public purposes land (both inner and outer) as well as the type of allowable public purposes for which it may be used and developed.

Table 6 specifies for each public purpose land (both inner and outer) the type of allowable public purposes for which it may be used and developed, the area and the expected staging. The staging for public purposes land is the same as the monetary component specified in section 3.

The IPPL forming part of each parcel of land is specified in Table 9.

Table 6 Inner public purpose land

ICP Project ID	Project Title & Description	Inner Public Purpose Land Area (ha)	Staging
Transport			
RD-01	Road: Greenhills Road from Commercial Drive to Healesville-Koo Wee Rup Road (between intersection extents): Purchase of land for second carriageway within 34 metre road reserve south of existing road reserve, between Commercial Drive and Healesville-Koo Wee Rup Road.	1.13	S-M
IN-01	Intersection Greenhills Road / Healesville-Koo Wee Rup Road – Purchase of land (ultimate). Major Roads Project Victoria delivering whole of intersection (excluding additional lane on Greenhills Road and south west left turn slip lane).	1.73	S-M
IN-02	Intersection Greenhills Road / Commercial Drive – Purchase of land (ultimate treatment) for roundabout at existing T intersection (interim treatment).	0.69	S

PAKENHAM SOUTH EMPLOYMENT - INFRASTRUCTURE CONTRIBUTIONS PLAN MAY 2023

IN-03	Intersection: Greenhills Road / North- South Road — Purchase of land (ultimate treatment) for roundabout (interim treatment).	0.03	М
IN-04	Intersection: Greenhills Road / McGregor Road – Purchase of land (ultimate treatment) for upgrade of intersection to signalised T intersection (interim treatment).	1.01	S-M
IN-05	Intersection: McGregor Road / East West Road – Purchase of land (ultimate treatment) for roundabout to ultimate standard.	0.00	L
Sub-Total		4.59	
Community & Recreation			
LP-01	Local Park Purchase of land for open space adjacent to Local Convenience Centre	1.19	М
LP-02	Local Park Purchase of land for central open space	0.71	М
LP-03	Local Park Purchase of land for southern open space	1.54	М
Sub-Total		3.44	
Total		8.03	

Public Open Space Contributions

The overall open space contribution for this ICP is identified in Land Budget Table 12 and Table 13. This ICP provides for the provision of public purpose land for local parks. The construction of local parks is considered developer works and separate from this ICP.

4.2 LAND COMPONENT

The following table summarises for each class of development specified in this ICP:

- The total area of contribution land
- The total area of transport inner public purpose land
- The total area of community and recreation inner public purpose land
- The total area of inner public purpose land
- The total area of outer public purpose land
- The ICP land contribution percentage.

Table 7 Public Purposes Land Summary

CLASS OF DEVELOPMENT	TOTAL CONTRIBUTION LAND (HA)	CLASS OF DEVELOPMENT PROPORTION OF PRECINCT	TRANSPORT PUBLIC PURPOSES LAND (HA)	RESIDENTIAL COMMUNITY & RECREATION PUBLIC PURPOSES LAND (HA)	EMPLOYMENT COMMUNITY & RECREATION PUBLIC PURPOSES LAND (HA)	TOTAL OUTER PUBLIC PURPOSE LAND (HA)	TOTAL PUBLIC PURPOSES LAND (HA)	TOTAL ICP CONTRIBUTION PERCENTAGE
Residential (Ha)	0.00	0%	0.0000	0.0000	0.0000	0.0000	0.0000	0
Commercial and Industrial (Ha)	168.41	100%	4.5900	0.0000	3.4400	0.0000	8.0300	4.77%
Total	168.41		4.5900	0.0000	3.4400	0.0000	8.0300	4.77%

The ICP land contribution percentage for a class of development is calculated by dividing the total area of public purpose land specified in this ICP that is attributable to that class of development by the total area of the contribution land in the ICP plan area in that class of development.

Where the need for a type of public purposes land is attributable to more than one class of development (for example, transport public purpose land), each development

class's share of the public purpose land is equal to its proportion of the total contribution land.

As public purpose land cannot be evenly distributed across all parcels, 1.0547ha (0 ha residential and 1.0547ha commercial and industrial) of inner public purpose land and 0 ha of outer public purpose land identified in Table 9, will be equalised by parcels that are required to provide less than the ICP land contribution percentage identified in Table 7.

Table 8 summarises for each class of development specified in this ICP: -

- total amount of IPPL (in hectares) that is provided over the ICP land contribution percentage;
- the total value of the credits for the IPPL over the ICP land contribution percentage;
- the total estimated value for any OPPL, the total land equalisation to be paid (IPPL credits plus OPPL estimated value);
- the total amount of IPPL that is equal to or less than the ICP land contribution percentage (this is IPPL (Ha) to be directly provided by each parcel and this land is not entitled to a credit); and

 the land equalisation rate (total land equalisation value divided by the total IPPL under the ICP land contribution percentage).

The land equalisation rate (\$ per Ha) is used to determine the land equalisation amount specified in Table 9. The land equalisation amount is required to paid by parcels which have a land contribution percentage that is less than the ICP land contribution percentage.

Table 8 ICP Land Equalisation Rate

CLASS OF DEVELOPMENT	TOTAL IPPL (HA) EQUAL TO OR LESS THAN ICP LAND CONTRIBUTION PERCENTAGE	TOTAL IPPL (HA) OVER ICP LAND CONTRIBUTION PERCENTAGE	TOTAL IPPL LAND CREDIT AMOUNT (FOR 'OVER' LAND)	TOTAL OUTER LAND ESTIMATED VALUE	TOTAL LAND EQUALISATION TO BE PAID	LAND EQUALISATION RATE (\$ PER HA)
Residential (Ha)	-	-	-	-	-	
Commercial and Industrial (Ha)	8.03	1.0547	\$4,573,162.12	-	\$4,573,162.12	\$4,336,187.08
Total	8.03	1.0547	\$4,573,162.12	-	\$4,573,162.12	

Table 9 specifies for each parcel of land in the ICP plan area:

- the area of IPPL forming part of the parcel
- the type of public purpose for which that IPPL may be used and developed
- the parcel contribution percentage

- the number of hectares that the parcel contribution percentage is above (land credit) or below (land equalisation) the ICP land contribution percentage
- a land credit amount or land equalisation amount
- the land equalisation amount expressed as a rate per net developable hectares in the parcel.

Table 9 Public Purpose Land Credit & Equalisation Amount

					Public Purpose Land				Land Credit Amount			Land Equalisation Amount		
PSP PARCEL ID	TOTAL CONTRIBUTION AREA (HECTARES)	Land Use	ICP Land Contribution Percentage (Hectares)	Transport (Hectares)	Residential Community and Parcreation (Hectares)	Commercial & Commercial & Community and Recreation (Hectares)	Parcel Contribution - Total (Hectares)	Parcel Contribution Percentage (Hectares)	Hectares	Total \$	Hectares	To E	\$ per NDHA	
1	29.1700	Employment	1.3909	1.7900	0.0000	0.0000	1.7900	6.14%	0.3991	\$1,636,465	0.0000	\$0.00	\$0.00	
2	18.5500	Employment	0.8845	0.3500	0.0000	1.1900	1.5400	8.30%	0.6555	\$2,936,697	0.0000	\$0.00	\$0.00	
3	0.9700	Employment	0.0463	0.0300	0.0000	0.0000	0.0300	3.09%	0.0000	\$0.00	0.0163	\$70,466.58	\$72,645.96	
4	24.6300	Employment	1.1744	0.6900	0.0000	0.0000	0.6900	2.80%	0.0000	\$0.00	0.4844	\$2,100,402.57	\$85,278.22	
5	95.0900	Employment	4.5340	1.7300	0.0000	2.2500	3.9800	4.19%	0.0000	\$0.00	0.5540	\$2,402,292.96	\$25,263.36	
SUB-TOTAL	168.4100		8.0300	4.5900	0.0000	3.4400	8.0300		1.0547	\$4,573,162.12	1.0547	\$4,573,162.12		
TOTALS PSP Pakenham South Employment	168.4100		8.0300	4.5900	0.0000	3.4400	8.0300		1.0547	\$4,573,162.12	1.0547	\$4,573,162.12		
Residential Total	0.0000		0.0000	0.0000	0.0000		0.0000		0.0000	\$0.00	0.0000	0.00		
Commercial & Industrial Total	168.4100		8.0300	4.5900		3.4400	8.0300		1.0547	\$4,573,162.12	1.0547	\$4,573,162.12		
Equalisation rate										\$4,336,187.08				

5 CONTRIBUTIONS & ADMINISTRATION

5.1 COLLECTING AGENCY

Cardinia Shire Council is the collecting agency for the purposes of Part 3AB of the *Planning and Environment Act 1987* (the Act) and this ICP. The monetary component and any land equalisation amount of an infrastructure contribution imposed under this ICP must be paid to the collecting agency. As the collecting agency, Cardinia Shire Council is responsible for the administration and enforcement of this ICP, including the payment of land credit amounts, in accordance with Part 3AB of the Act.

5.2 DEVELOPMENT AGENCY

Cardinia Shire Council is the development agency for the purposes of Part 3AB of the Act and this ICP. The development agency is responsible provision of the infrastructure projects and acquisition of outer public purpose land identified in this ICP. As the development agency, Cardinia Shire Council is also responsible for the proper administration of this ICP in accordance with Part 3AB of the Act.

5.3 NET DEVELOPABLE AREA

The monetary component of Metropolitan Greenfield Growth Area ICPs are payable on the Net Developable Area (NDA) of land on any given development site (NDA is defined in Appendix 1 Definitions).

To align with the classes of development specified in this ICP, the NDA is divided into:

- Net Developable Area Residential (NDA-R) the NDA for the residential class of development
- Net Developable Area Employment (NDA-E) the NDA for the commercial and industrial class of development.

The NDA for this ICP has been calculated in Table 12 and Table 13. Error! Reference source not found.12 is the summary land use budget which summarises the land requirements and net developable area for the ICP plan area as a whole. Error! Reference source not found. is the parcel specific land use budget which specifies the net developable area and land requirements for each parcel of land in the ICP plan area.

For the purposes of this ICP, the number of net developable hectares will only change if the Collecting Agency agrees to a variation to the parcel specific land budget and associated tables in the PSP and ICP.

5.4 CONTRIBUTION LAND

The land component of the infrastructure contribution is calculated based on the contribution land

The contribution land specified in this ICP is the land in the ICP plan area in respect of which an infrastructure contribution is to be imposed under this plan if any of that land is developed. It excludes encumbered land, land already used or developed for a public purpose and land that is exempt from paying an infrastructure contribution under the *Ministerial Direction on the Preparation and Content of Infrastructure Contributions Plans.* It includes the Net Developable Area and Inner Public Purpose Land.

The contribution land in the ICP plan area is specified in Error! Reference source not found.12 and Error! Reference source not found.13.

5.5 LEVY RATES AND CLASSES OF DEVELOPMENT

Annexure 1 to the *Ministerial Direction on the Preparation and Content of Infrastructure Contributions Plans* specifies standard levy rates for two classes development for Metropolitan Greenfield Growth Areas – 'residential development' and 'commercial and industrial development'

Error! Reference source not found. 10 specifies the standard levy rate for each class of development.

- the classes of development
- the standard levy rate that applies to each class of development

Table 10 Classes of Development & Standard Levy Rates

CLASS OF DEVELOPMENT	TRANSPORT CONSTRUCTION	COMMUNITY & RECREATION CONSTRUCTION	TOTAL STANDARD LEVY RATE
Residential	\$129,862	\$94,308	\$224,170
Commercial and Industrial	\$129,862	\$0	\$129,862

5.6 ESTIMATED VALUE OF PUBLIC PURPOSE LAND

A land credit amount specified in this ICP is based on the estimated value of the inner public purpose land in that parcel of land determined in accordance with Part 3AB of the Act and the *Ministerial Direction on the Preparation and Content of Infrastructure Contributions Plans* and the *Infrastructure Contributions Plan Guidelines* (Ministerial Direction).

The component of a land equalisation amount specified in this ICP that relates to any outer public purpose land is based on the estimated value of the outer public purpose land determined in accordance with the method specified in the Ministerial Direction.

The component of a land equalisation amount specified in this ICP that relates to any inner public purpose land is based on the estimated value of land credit amounts for inner public purpose land.

The estimated value of inner public purpose land in a parcel of land is required to be calculated when the **parcel contribution percentage** of that land is more than the **ICP land contribution percentage** for the class of development.

The parcels of land with a land contribution percentage that is more than the ICP public land contribution percentage are identified in Table 09.

5.7 PAYMENT OF CONTRIBUTIONS

5.7.1 TIMING OF PAYMENT OF MONETARY COMPONENT & LAND EQUALISATION AMOUNTS

Subdivision of land

If the development of the land involves a plan under the *Subdivision Act 1988*, the monetary component (standard levy and supplementary levy) and any land equalisation amount of an infrastructure contribution must be paid to the Collecting Agency for the land after certification of the relevant plan of subdivision but cannot be required more than 21 days prior to the issue of a Statement of Compliance with respect to that plan.

If the subdivision is to be developed in stages, only the monetary component and any land equalisation amount for the stage to be developed is required paid to the Collecting Agency within 21 days prior to the issue of a Statement of Compliance for

that stage, provided that a Schedule of Infrastructure Contributions is submitted with each stage of the plan of subdivision. The Schedule must show the amount of the infrastructure contributions payable for each stage and the value of the contributions for prior stages to the satisfaction of the Collecting Agency.

If the Collecting Agency agrees to works in lieu of payment of the monetary component, the land owner must enter into an agreement under Section 173 of the *Planning and Environment Act 1987* in respect of the proposed works in lieu.

Development of land where no subdivision is proposed

Provided an infrastructure contribution has not yet been collected for development of the subject land, the monetary component and any land equalisation amount of an infrastructure contribution must be paid to the Collecting Agency before the issue of a building permit for each net developable hectare proposed to be developed prior to the commencement of any development (development includes buildings, car park, access ways, landscaping and ancillary components). If the Collecting Agency agrees to works in lieu of payment of the monetary component, the land owner must enter into an agreement, or other suitable arrangement, under Section 173 of the *Planning and Environment Act 1987* in respect of the proposed works or provision of land in lieu.

Where no building permit is required

Where no building permit is required, the monetary component and any land equalisation amount of an infrastructure contribution must be paid to the Collecting Agency prior to the commencement of any development in accordance with a permit issued under the Act, unless otherwise agreed by the Collecting Agency in a Section 173 agreement.

If the Collecting Agency agrees to works in lieu of payment of the monetary component, the land owner must enter into an agreement under Section 173 of the *Planning and Environment Act 1987* in respect of the proposed works or provision of land in lieu.

5.7.2 INNER PUBLIC PURPOSE LAND

If any land component of an infrastructure contribution includes inner public purpose land, that inner public purpose land must be provided in accordance with section 46GV of the Act.

5.8 PAYMENT OF LAND CREDIT AMOUNTS

A person is entitled to be paid the land credit amount specified in this ICP in relation to a parcel of land if:

- on development of that parcel the person must, in accordance with section 46GV(4) of the Act, provide inner public purpose land forming part of that parcel to the collecting agency or a development agency; and
- the parcel contribution percentage of the parcel of land to be developed is more than the ICP land contribution percentage for that class of development.

The land credit amount is to be paid by the Collecting Agency to the landowner at a time to be agreed, but not before lodgement of a subdivision plan. This may be formalised in a section 173 agreement if the Collecting Agency and landowner agree.

5.9 DEVELOPMENT EXEMPT FROM CONTRIBUTIONS

Some classes of development are exempt from infrastructure contributions. Where land is subdivided or developed for an exempt purpose, as listed below, and the land is subsequently used for a purpose other than as one of those exempt uses, the owner of that land must pay to the Collecting Agency infrastructure contributions in accordance with the provisions of this ICP. The levy must be paid within 28 days of the date of the commencement of the construction of any buildings or works for that alternative use.

5.9.1 SCHOOLS

The development of land for government and non-government schools are exempt from the requirement to pay an infrastructure contribution levy in accordance with the *Ministerial Direction on the Preparation and Content of Infrastructure Contributions Plans.*

5.9.2 HOUSING

Any housing to be provided by or on behalf of the Department of Health & Human Services (DHHS) is exempt from the requirement to pay an infrastructure contributions levy in accordance with the *Ministerial Direction on the Preparation and Content of Infrastructure Contributions Plans*.

5.10 WORKS IN KIND

Under section 46GX of the Act, the Collecting Agency may accept the provision of works, services or facilities by an applicant in part or full satisfaction of the monetary component of an infrastructure contribution payable by the applicant to the collecting agency ('works in kind').

Before accepting the provision of works in kind, the collecting agency must obtain the agreement of the development agency or agencies specified in this ICP.

The collecting agency should only accept the provision of works in kind if:

- The works in kind constitute part or all of the delivery of an infrastructure project(s) identified in this ICP, to the satisfaction of the collecting agency and development agency.
- The Collection Agency and Development Agency have agreed that the timing of the works in kind is consistent with priorities in this ICP (alternatively a credit for works may be delayed to align with clearly identified and published development priorities).
- The works in kind are defined and agreed in a section 173 agreement.
- The detailed design of the works in kind is to the satisfaction of the Development Agency and any others identified in permit conditions.

If the Collecting and Development Agencies accept the provision of works in kind:

- The value of the works in kind will be negotiated between the Collecting Agency and the applicant;
- The monetary component the infrastructure contribution payable by the applicant will be offset by the agreed value of the works in kind; and

The land component and any land equalisation amounts or land credit amounts cannot be accepted as works in kind.

5.10.1 INTERIM AND TEMPORARY WORKS

Interim and temporary works are not considered as eligible for works in kind credits against this ICP, unless agreed to by the Collecting and Development Agencies.

5.11 WORKS IN KIND REIMBURSEMENT

If the Collecting Agency agrees to accept works under section 46GX of the Act and the value of those works is greater than the monetary component of the infrastructure contribution payable by the applicant, the applicant is entitled to be reimbursed the difference between the two amounts.

The details of a reimbursement must be negotiated with and agreed to by the Collecting Agency and Development Agency.

5.12 FUNDS ADMINISTRATION

The contributions made under this ICP will held by the Collecting Agency until required for the provision of infrastructure projects. Details of contributions received, and expenditures will be held by the Collecting Agency in accordance with the provisions of the Local Government Act 1989, the Planning and Environment Act 1987 and the Ministerial Reporting Requirements for Infrastructure Contributions Plans.

5.13 ANNUAL INDEXATION OF STANDARD LEVY RATES

The standard levy rates specified in this ICP will be indexed in accordance with the indexation method specified in Annexure 1 of the *Ministerial Direction on the Preparation and Content of Infrastructure Contributions Plans* on 1 July each year.

The indices used in the indexation method are set out in Table 11.

Table 11 Indices

CLASS OF INFRASTRUCTURE	INDEX
Community and recreation construction	Australian Bureau of Statistics Producer Price Indexes Non-Residential Building Construction Index, Victoria (Catalogue 6427.0, Table 17 Output of the Construction Industries

Transport construction

Australian Bureau of Statistics Producer Price Indexes Road & Bridge Construction Index, Victoria (Catalogue 6427.0, Table 17 Output of the Construction Industries)

5.14 ADJUSTMENT OF LAND CREDIT LAND AMOUNTS

The land credit amounts specified in this ICP will be adjusted in accordance with the method of adjustment specified in Annexure 1 of the *Ministerial Direction on the Preparation and Content of Infrastructure Contributions Plans* on 1 July each year.

5.15 ADJUSTMENT OF LAND EQUALISATION AMOUNTS

The land equalisation amounts specified in this ICP will be adjusted in accordance with the method of adjustment specified in Annexure 1 of the *Ministerial Direction on the Preparation and Content of Infrastructure Contributions Plans* on 1 July each year.

PAKENHAM SOUTH EMPLOYMENT - INFRASTRUCTURE CONTRIBUTIONS PLAN MAY 2023

6 APPENDIX 1 DEFINITIONS

Collecting Agency

The Minister, public authority or municipal council specified in an infrastructure contributions plan as the entity that an infrastructure levy is payable to in accordance with Part 3AB of the Planning and Environment Act 1987.

Contribution Land

Is the land in the ICP plan area of an infrastructure contribution plan in respect of which an infrastructure contribution is to be imposed under the plan if any of that land is developed.

This excludes encumbered land, existing public purposes land and land that is exempt from paying a contribution. It includes Net Developable Area and Inner Public Purpose

Land

Development Agency

The Minister, public authority or municipal council specified in an infrastructure contributions plan as the entity responsible for works, services or facilities and public purpose land specified in this ICP plan.

Gross Developable Area

Total precinct area excluding encumbered land, arterial roads and other roads with four or more lanes.

Inner Public Purpose Land

Land within the ICP plan area that is specified in this ICP as land to be set aside for public purposes.

Net Developable Area (NDA)

Land within a precinct available for development. This excludes encumbered land, arterial roads, railway corridors, schools and community facilities and public open space. It includes lots, local streets and connector streets. Net Developable Area may be expressed in terms of hectare units (for example NDHa).

Land Budget Table

A table setting out the ICP plan area, contribution land, net developable area and the classes of development.

Outer Public Purpose Land outside of the ICP plan area that is specified in this ICP as land to be acquired for public purposes.

Works in Kind

Any works, services or facilities accepted by the collecting agency in a part or full satisfaction of the monetary component of an infrastructure contribution.

7 APPENDIX 2 LAND

Plan 4 Land Use Budget

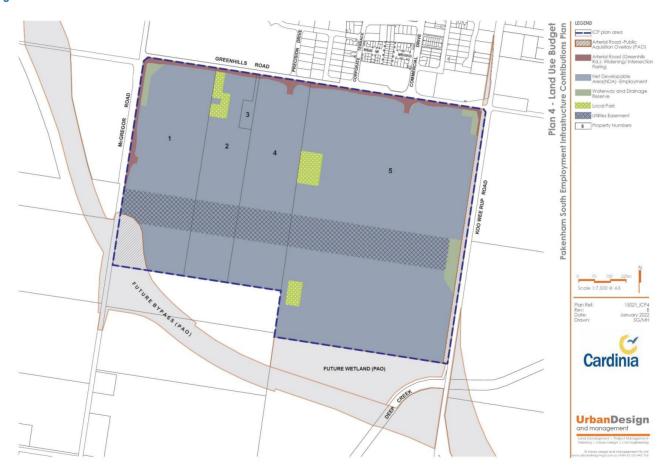


Table 12 Summary Land Use Budget

Description	% OF NDA		
TOTAL PRECINCT AREA (ha) Transport Arterial Road - Public Acquisition Overlay Arterial Road - New / Widening / Intersection Flaring (ICP land) Sub-total Transport Open Space Service Open Space Waterway and Drainage Reserve Sub-total Service Open Space Local Network Park (ICP land) Sub-total Credited Open Space Local Network Park (ICP land) Sub-total Credited Open Space Total All Open Space Total All Open Space Total All Open Space TOTAL NET DEVELOPABLE AREA - (NDA) Ha 188.64 1.04% 1.05% 1.04% 1.05% 1.04% 1.05% 1			
Transport Arterial Road - Public Acquisition Overlay Arterial Road - New / Widening / Intersection Flaring (ICP land) Sub-total Transport Open Space Service Open Space Waterway and Drainage Reserve Sub-total Service Open Space Local Network Park (ICP land) Sub-total Credited Open Space Local Network Park (ICP land) Sub-total Credited Open Space Total All Open Space Total All Open Space TOTAL NET DEVELOPABLE AREA - (NDA) Ha NET DEVELOPABLE AREA - RESIDENTIAL (NDAR) Ha O.00 O498 3.04% 4.59 2.49% 5.62 3.04% 4.59 2.58 1.40% 2.58 1.4	3 34%		
Arterial Road - Public Acquisition Overlay Arterial Road - New / Widening / Intersection Flaring (ICP land) Sub-total Transport Open Space Service Open Space Waterway and Drainage Reserve Sub-total Service Open Space Credited Open Space Local Network Park (ICP land) Sub-total Credited Open Space 1.40% Sub-total Credited Open Space Local Network Park (ICP land) Sub-total Credited Open Space Total All Open Space Total All Open Space TOTAL NET DEVELOPABLE AREA - (NDA) Ha 168.41 91.21% NET DEVELOPABLE AREA - RESIDENTIAL (NDAR) Ha 0.00 0.00%	3 34%		
Arterial Road - New / Widening / Intersection Flaring (ICP land) Sub-total Transport Open Space Service Open Space Waterway and Drainage Reserve Sub-total Service Open Space Local Network Park (ICP land) Sub-total Credited Open Space Local Network Park (ICP land) Sub-total Credited Open Space Total All Open Space Total All Open Space TOTAL NET DEVELOPABLE AREA - (NDA) Ha NET DEVELOPABLE AREA - RESIDENTIAL (NDAR) Ha 10.21 4.59 2.49% 10.21 5.5% 1.40% 2.58 1.40% 2.58 1.40% 2.58 1.40% 2.58 1.40% 2.58 1.40% 2.58 1.40% 2.58 1.40% 2.58 1.40% 2.58 2.58 2.58 2.58 2.58 2.58 2.58 2.58	3 34%		
Sub-total Transport 10.21 5.5% Open Space Service Open Space Waterway and Drainage Reserve 2.58 1.40% Sub-total Service Open Space 2.58 1.40% Credited Open Space Local Network Park (ICP land) 3.44 1.9% Sub-total Credited Open Space 3.44 1.9% Total All Open Space 6.02 3.3% TOTAL NET DEVELOPABLE AREA - (NDA) Ha 168.41 91.21% NET DEVELOPABLE AREA - RESIDENTIAL (NDAR) Ha 0.00 0.00%			
Open Space Service Open Space Waterway and Drainage Reserve Sub-total Service Open Space Credited Open Space Local Network Park (ICP land) Sub-total Credited Open Space Total All Open Space Total All Open Space TOTAL NET DEVELOPABLE AREA - (NDA) Ha NET DEVELOPABLE AREA - RESIDENTIAL (NDAR) Ha O.00 O.00%	2.73%		
Service Open Space Waterway and Drainage Reserve Sub-total Service Open Space 2.58 1.40% Credited Open Space Local Network Park (ICP land) Sub-total Credited Open Space Total All Open Space Total All Open Space TOTAL NET DEVELOPABLE AREA - (NDA) Ha NET DEVELOPABLE AREA - RESIDENTIAL (NDAR) Ha 0.00 0.00%	6.06%		
Service Open Space Waterway and Drainage Reserve Sub-total Service Open Space 2.58 1.40% Credited Open Space Local Network Park (ICP land) Sub-total Credited Open Space Total All Open Space Total All Open Space TOTAL NET DEVELOPABLE AREA - (NDA) Ha NET DEVELOPABLE AREA - RESIDENTIAL (NDAR) Ha 0.00 0.00%			
Waterway and Drainage Reserve Sub-total Service Open Space Credited Open Space Local Network Park (ICP land) Sub-total Credited Open Space Total All Open Space Total All Open Space TOTAL NET DEVELOPABLE AREA - (NDA) Ha 2.58 1.40% 2.58 1.40% 1.9% 2.58 1.40% 1.9% 3.44 1.9% 3.44 1.9% 6.02 3.3% TOTAL NET DEVELOPABLE AREA - (NDA) Ha 168.41 91.21%			
Sub-total Service Open Space Credited Open Space Local Network Park (ICP land) Sub-total Credited Open Space Total All Open Space TOTAL NET DEVELOPABLE AREA - (NDA) Ha 2.58 1.40% 3.44 1.9% 5.44 1.9% 6.02 3.3% TOTAL NET DEVELOPABLE AREA - (NDA) Ha 168.41 91.21% NET DEVELOPABLE AREA - RESIDENTIAL (NDAR) Ha 0.00 0.00%			
Credited Open Space Local Network Park (ICP land) Sub-total Credited Open Space Total All Open Space TOTAL NET DEVELOPABLE AREA - (NDA) Ha 168.41 91.21% NET DEVELOPABLE AREA - RESIDENTIAL (NDAR) Ha 0.00 0.00%	1.53%		
Local Network Park (ICP land) Sub-total Credited Open Space 3.44 1.9% Total All Open Space 6.02 3.3% TOTAL NET DEVELOPABLE AREA - (NDA) Ha 168.41 91.21% NET DEVELOPABLE AREA - RESIDENTIAL (NDAR) Ha 0.00 0.00%	1.53%		
Sub-total Credited Open Space 3.44 1.9% Total All Open Space 6.02 3.3% TOTAL NET DEVELOPABLE AREA - (NDA) Ha 168.41 91.21% NET DEVELOPABLE AREA - RESIDENTIAL (NDAR) Ha 0.00 0.00%			
Total All Open Space 6.02 3.3% TOTAL NET DEVELOPABLE AREA - (NDA) Ha 168.41 91.21% NET DEVELOPABLE AREA - RESIDENTIAL (NDAR) Ha 0.00 0.00%	2.04%		
TOTAL NET DEVELOPABLE AREA - (NDA) Ha 168.41 91.21% NET DEVELOPABLE AREA - RESIDENTIAL (NDAR) Ha 0.00 0.00%	2.04%		
NET DEVELOPABLE AREA - RESIDENTIAL (NDAR) Ha 0.00 0.00%	3.57%		
NET DEVELOPABLE AREA - RESIDENTIAL (NDAR) Ha 0.00 0.00%			
NET DEVELOPABLE AREA - EMPLOYMENT (NDAE) Ha 168.41 91.21%			
NET DEVELOPABLE AREA - EMPLOYMENT (NDAE) Ha 168.41 91.21%			
Employment Local Open Space (expressed as % of NDAE) Hectares	of NDAE		
Local Network Park (ICP land) 3.44	2.04%		
Sub-total 3.44	2.04%		
Total Open Space 3.44			
	2.04%		

PAKENHAM SOUTH EMPLOYMENT – INFRASTRUCTURE CONTRIBUTIONS PLAN MAY 2023

2.

Table 13 Parcel Specific Land Use Budget

		Tran	sport	Open S	pace		
PSP PROPERTY ID		Arteria	al Road	Service (Uncredited) Open Space	Credited Open Space	tares)	ares)
	TOTAL AREA GROSS (HECTARES)	Arterial Road - Public Acquisition Overlay	Arterial Road - New / Widening / Intersection Flaring (ICP land)	Waterway and Drainage Reserve	Local Network Park (ICP land)	Total Net Developable Area (Hectares)	Total Contributions Land (Hectares)
1	34.82	3.09	1.79	0.77	-	29.17	1.79
2	20.09	-	0.35	-	1.19	18.55	1.54
3	1.00	-	0.03	-	-	0.97	0.03
4	25.32	-	0.69	-	-	24.63	0.69
5	103.41	2.53	1.73	1.81	2.25	95.09	3.98
SUB-TOTAL	184.64	5.62	4.59	2.58	3.44	168.41	8.03

TOTALS PSP Pakenham South Employment	184.64	5.62	4.59	2.58	3.44	168.41	8.03
Residential	0.00	0.00	0.00	0.00	0.00	0.00	0.00
Employment	184.64	5.62	4.59	2.58	3.44	168.41	8.03

Pakenham South Employment Infrastructure Contributions Plan May 2023

Planning and Environment Act 1987

CARDINIA PLANNING SCHEME AMENDMENT C273CARD PRESCRIBED AMENDMENT

EXPLANATORY REPORT

Who is the planning authority?

This amendment has been prepared by the Minister for Planning, who is the planning authority for this amendment.

The amendment has been made at the request of Cardinia Shire Council.

Land affected by the amendment

The amendment applies to land within the boundary of the Pakenham South Employment Precinct Structure Plan area as depicted on Map 1 below. The PSP applies to approximately 185 Hectares of land generally bound by Greenhills Road to the north, Healesville-Koo Wee Rup Road to the east, Green Wedge zoned land to the south and McGregor Road to the west.



Map 1 – Land affected by the amendment

What the amendment does

The amendment introduces Schedule 2 to Clause 45.11 Infrastructure Contributions Overlay into the Cardinia Planning Scheme, which applies to the land and implements the Pakenham South Employment Infrastructure Contributions Plan (May 2023).

More specifically the amendment:

 Inserts a new Schedule 2 to the Infrastructure Contributions Overlay (ICO2) into the Cardinia Planning Scheme and applies ICO2 to the land within the amendment area.

- Amends the Schedule to Clause 72.03 to include one new planning scheme map 16ICO.
- Amends the Schedule to Clause 72.04 to include a new incorporated document titled Pakenham South Employment Infrastructure Contributions Plan (May 2023).

Prescribed amendment

The amendment is a prescribed class of amendment listed in Regulation 8 of the *Planning and Environment Regulations 2015*. The amendment has been prepared under section 20A of the Planning and Environment Act 1987 (the Act) and meets the criteria at 1(pa) of the Planning and Environmental Regulations 2015, being:

- The purpose of the infrastructure contributions plan is to fund the provisions of works, services or facilities identified in a precinct structure plan or strategic plan and plan preparation costs within the meaning of Part 3AB of the Act; and
- ii. An amendment to the planning scheme to incorporate the precinct structure plan or strategic plan (as the case requires) has been approved and;
- iii. The infrastructure contributions plan imposes an infrastructure levy consisting solely of one or more standard levy rates for land in the area to which the precinct structure plan or strategy applies (as the case requires).

Exhibition and notification requirements of sections 17, 18 and 19 of the Act do not apply in respect to this amendment.

Where you may inspect this amendment

The amendment can be inspected free of charge at the Cardinia Shire website at https://creating.cardinia.vic.gov.au/Pakenham-South-Employment-Precinct-Structure-Plan

The amendment is available for public inspection, free of charge, during office hours at the following places:

Cardinia Shire Council

20 Siding Avenue Officer VIC 3809

https://www.cardinia.vic.gov.au

The amendment can also be inspected free of charge at the Department of Transport and Planning website at www.planning.vic.gov.au/public-inspection or by contacting 1800 789 386 to arrange a time to view the amendment documentation.