

Town Planning Committee Meeting Minutes

Monday 6 March 2023

Commenced at 7:00 PM

Council Chambers 20 Siding Avenue, Officer Victoria



Members: Cr Tammy Radford Mayor

Cr Jack Kowarzik Deputy Mayor

Cr Kaye Cameron

Cr Stephanie Davies

Cr Jeff Springfield

Cr Graeme Moore

Cr Collin Ross

Cr Brett Owen

Cr Carol Ryan

Officers: Carol Jeffs Chief Executive Officer

Peter Benazic General Manager Infrastructure and

Environment

Lili Rosic General Manager Liveable Communities

Debbie Tyson General Manager Governance, Facilities and

Economy

Jenny Scicluna General Manager Customer, People and

Performance

Doug Evans Manager Governance

Jack Coogan Governance Officer



Order of Business

1	Opening And Prayer	3
2	Acknowledgements	3
3	Apologies	3
4	Declaration Of Interests	3
5	Ordinary Business	4
	5.1 T210561 PA - Use And Development Of The Land For A Dwelling And Outbuilding And The Removal Of Vegetation At 31 Walford Road, Beaconsfield	d
	Upper	4
	5.2 Planning Matters VCAT Report	.36
	5.3 Planning Matters Dealt With By Officers Under Delegated Authority	.40
	5.4 Planning Scheme Amendment Activity Report	.49



1 Opening And Prayer

Meeting opened at 7:00pm.

I would ask those gathered to join us now for a few moments of silence as we reflect on our roles in this chamber. Please use this opportunity for reflection, Prayer or thought, to focus on our shared intention to work respectfully together for the well-being of our whole community.

2 Acknowledgements

Cardinia Shire Council acknowledges that we are on the traditional land of the Bunurong and Wurundjeri people and pay our respects to their elders past, present and emerging.

3 Apologies

Cr Jeff Springfield was an apology for this meeting.

4 Declaration Of Interests

Nil.



5 Ordinary Business

5.1 T210561 PA - Use and Development of the Land for a Dwelling and Outbuilding and the Removal of Vegetation at 31 Walford Road, Beaconsfield Upper

Responsible GM: Lili Rosic
Author: Dean Haeusler

Recommendation(s)

That Council refuse planning permit application T210561 for the use and development of land for a Dwelling and outbuilding and removal of native vegetation on the following grounds:

- 1. The proposal does not respond to the purposes or decision guidelines of Clause 35.06 Rural Conservation Zone and Schedule 2 Conservation Values.
- 2. The proposal results in unnecessary bushfire risk, pursuant to Clause 44.06 Bushfire Management Overlay and associated Planning Policy and Local Planning Policy Framework provisions and is not a solely appropriate planning justification for the required vegetation removal.
- 3. The proposal does not respond to the statement of significance, environmental objectives or decision guidelines of Clause 42.01 Environmental Significance Overlay and Schedule 1 Northern Hills.
- 4. The proposal does not respond to the decision guidelines of Clause 52.17 Native Vegetation (and results in significant habitat destruction of an endangered species (Eucalyptus Fulgens), registered under the Flora and Fauna Guarantee Act 1988 threatened species list).
- 5. The proposal does not appropriately respond to a number of visions, strategies and objectives of Clause 11 Settlement, Clause 12 Environmental and Landscape Values, Clause 13 Environmental Risks and Amenity, Clause 15 Built Environment and Heritage, Clause 16 Housing, Clause 21.02 Environment, Clause 21.03 Settlement and Housing and Clause 21.07 Local Areas Hills Region.

Attachments

- 1. Locality Map [**5.1.1** 1 page]
- 2. Development and Tree Removal Plans [5.1.2 5 pages]

Executive Summary

APPLICATION NO.:	T210561
APPLICANT:	Alison Tunnard
LAND:	31 Walford Road, Beaconsfield Upper 3808



PROPOSAL:	Use and development of land for a dwelling and outbuilding, and removal of native vegetation		
PLANNING CONTROLS:	Rural Conservation Zone – Schedule 2 (RCZ2) Bushfire Management Overlay Environmental Significance Overlay – Schedule 1 (ESO1)		
NOTIFICATION & OBJECTIONS:	Pursuant to Section 52 of the Planning and Environment Act 1987, the application was advertised by sending notices to nearby property owners and occupiers. No objections received.		
KEY PLANNING CONSIDERATIONS:	 Response to Planning Policy Framework Response to the Rural Conservation Zone Vegetation Removal and environmental impacts Bushfire considerations 		
RECOMMENDATION:	Refusal of application.		

Background

- **T210561** was lodged in July 2021, and a Request for Further Information (RFI) was issued in October 2021 identifying concerns with the proposal including siting of the dwelling, impact upon the landscape, vegetation impacts and bushfire risk.
- A response to the RFI was provided in March 2022, and a subsequent Section 50 Amendment to the Application was received in April 2022.
- Prior to notification (advertising) of the application, ongoing discussions between Council Officers and the applicant occurred in relation to ongoing concerns with the proposal.
- Notification of the application occurred in May 2022, with no objections received.
- The appropriate internal and external referrals have been undertaken, as discussed within this report.

Subject Site

The approximate 8.06ha (80,600m2) rectangular site is located on the northern side of Walford Road (gravel road), located approximately 4.8km east of Beaconsfield Upper and 4km west of Pakenham Upper.

The site is void of any structures and is heavily vegetated with the exception of a narrow cleared area of approximately 15-20m in width adjacent to the western property boundary. The title also includes a carriageway easement along the western property boundary which provides access to 95 Walford Road to the north (rear).

The majority of the canopy vegetation is Eucalyptus fulgens (Green Scentbark) and Eucalyptus radiata (Narrow-Leaved Peppermint). Understory is described as 'diverse' and dominated by indigenous species such as Burgan, Scrub Sheoak, Yellow Rice-flower, Wiry Spear-grass, Red-fruiting Saw-sedge and native herbs and flowers including Chocolate Lily, Common Rice-flower, Milkmaids, Small Grass-tree, Bluebells and Twining Glycine. Weed species are limited on the site, with the exception of the vacant pasture grass along the western boundary. Site inspections have noted native bees, wombats and other ground-dwelling species. Further,



assessment reports have identified the site is likely home to a number of protected species such as White Star Bush, Angahook Pink-Fingers and Purple Diuris.

The undulating topography of the site and dense vegetation makes much of the site inaccessible via vehicle. The site is located within a mosaic area of heavily vegetated areas, punctuated by scattered remnant vegetation and farmland / lifestyle living arrangements. Surrounds include:

- To the east of the site is open farm land, with properties that are accessed via Toomuc Valley Road. A number of dwellings are located within the open areas, generally located within close proximity to the road frontage.
- To the south is Walford Road, and further south is a mixture of open areas subject to dwellings and lifestyle properties, and more dense areas of vegetation.
- To the west is a similar sized property addressed as 25 Walford Road, Beaconsfield Upper which includes a dwelling in an open area (front portion of the property), with dense vegetation in the rear half of the property. Further west are a mixture of lot sizes, with the majority of lots having a vacant portion of land subject to a dwelling.
- To the north is a heavily vegetated area and Walford Creek, with a number of lots benefiting from vacant areas subject to dwellings.



Figure 1 - Aerial imagery of the site (highlighted in blue) and immediate surrounds (Nearmap, February 2022)





Figure 2 - Aerial imagery of the site (blue) and wider surrounds (Nearmap, February 2022)

Relevance to Council Plan

- 3.1 We value our natural assets and support our biodiversity to thrive.
- 3.1.3 Work with community to improve and manage our natural assets, biodiversity and cultural heritage.

Proposal

The proposal seeks to construct a dwelling and outbuilding accessed via a driveway, and remove native vegetation associated with bushfire risk and effluent field.

The proposed **double-story dwelling** is to be set back 39m from the front property boundary, and 36.8m from the site property boundary. The dwelling is to comprise of three bedrooms however is to have a total building area of 640m2 as follows:

- Ground Floor to comprise of three bedrooms (1 x master with walk in robe and ensuite), study, family bathroom, open plan kitchen/dining/living and a 147m2 alfresco/deck area
- Sub-Floor area to include a gym, billiard room, sitting room, bar area, theatre, laundry, powder room, 62m2 of alfresco/balcony area and a double car garage.

To the rear of the dwelling is a **proposed 11 x 17m (187m2) outbuilding** associated with the dwelling ("barn") incorporating a shed area and workshop area. The outbuilding requires 3m of fill to create a flat pad for the 4.259m outbuilding.

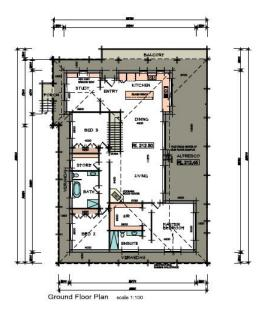
A driveway is proposed to connect to the existing crossover and accessway located within the carriageway easement, providing vehicular access to the dwelling, with a large gravel pad area connecting the dwelling and the outbuilding.



Further, a **540m2 effluent envelope** is proposed, which is to be located approximately **16m** to the east of the outbuilding.

To accommodate the dwelling (and associated bushfire risk), outbuilding and effluent area a total of

0.76ha of land is to partially cleared, and 0.26ha is to be fully cleared of native vegetation, totalling an area of 1.024ha to be impacted which incorporates a minimum of 92 trees to be removed.



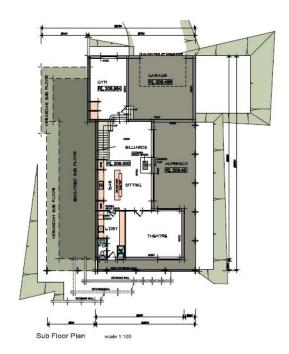


Figure 3 - Floor Plan (left) and Sub Floor Plan (right).



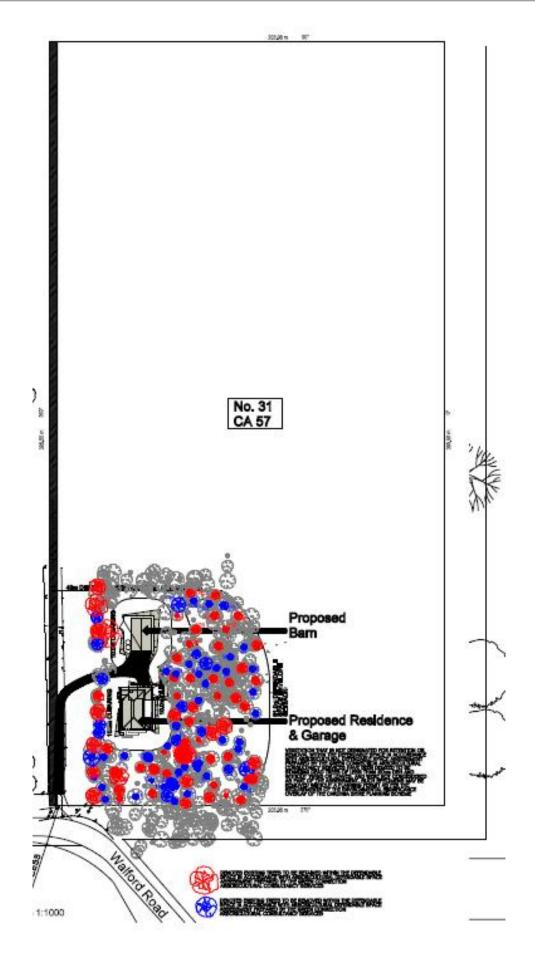




Figure 4 - Site Plan identifying proposed development is to be located within the south-west corner of the site.

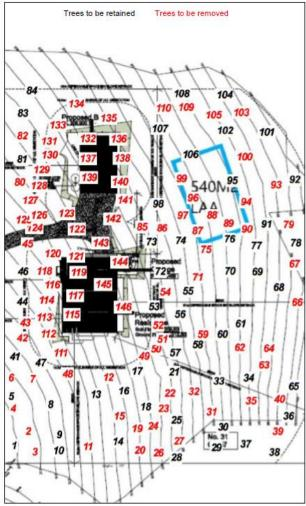


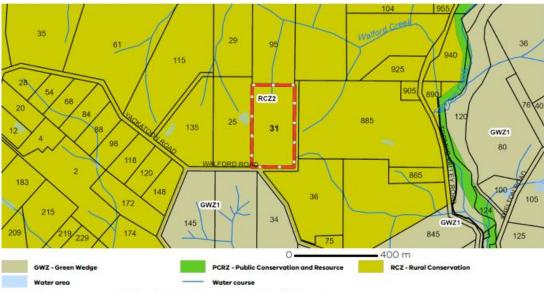
Figure 5 - Tree Removal Plan (The Green Connection, Version 2, February 2022)

Planning Scheme Provisions

Zone

The land is subject to the Rural Conservation Zone – Schedule 2 (RCZ2 – Conservation Values).





Note: labels for zones may appear outside the actual zone - please compare the labels with the legen

Figure 6 - Zoning Map of the subject site.

Overlays

The land is subject to the following overlays of the Cardinia Planning Scheme:

- Bushfire Management Overlay
- Environmental Significance Overlay Schedule 1 (ESO1 Northern Hills)

Planning Policy Framework (PPF)

The relevant provision of the PPF include:

- Clause 11 Settlement, inclusive of Clause 11.02-1S Settlement
- Clause 12 Environmental and Landscape Values, inclusive of Clause 12.01-1S
 Protection of Biodiversity, Clause 12.01-2S Native Vegetation Management and Clause 12.05-2S Landscapes
- Clause 13 Environmental Risks and Amenity, inclusive of Clause 13.02-1 Bushfire Planning.
- Clause 15 Built Environment and Heritage, inclusive of Clause 15.01-1S Urban Design,
 Clause 15.01-2S Building Design and Clause 15.01-6S Design for Rural Areas
- Clause 16 Housing, inclusive of Clause 16.01-1S Housing Supply and Clause 16.01-3S Rural Residential Development.

Local Planning Policy Framework (LPPF)

The relevant provision of the LPPF include:

- Clause 21.01 Cardinia Shire Key Issues and Strategic Vision
- Clause 21.02 Environment, inclusive of Clause 21.02-2 Landscape, Clause 21.02-3 Biodiversity and Clause 21.02-4 Bushfire Management
- Clause 21.03 Settlement and Housing, including Clause 21.03-1 Housing, Clause 21.03-4 Rural Townships, Clause 21.03-5 Rural Residential and Rural Living Development
- Clause 21.07 Local Areas Hills Region

Particular / General Provisions and Incorporated / Reference Documents

The relevant provisions and documents are:

- Clause 52.12 Bushfire Protection Exemptions
- Clause 52.17 Native Vegetation
- Clause 53.02 Bushfire Planning
- Clause 65 Decision Guidelines



Planning Permit Triggers

The proposal requires a planning permit under the following provisions of the Cardinia Planning Scheme:

- Pursuant to Clause 35.06-1 of the Rural Conservation Zone, a planning permit is required to use the land for the purpose of a dwelling.
- Pursuant to Clause 35.06-5 of the Rural Conservation Zone a planning permit is required to construct buildings associated with a section 2 use (dwelling) and earthworks.
- Pursuant to Clause 44.06-2 of the Bushfire Management Overlay, a planning permit is required for buildings and works associated with a dwelling.
- Pursuant to Clause 42.01-2 of the Environmental Significance Overlay a permit is required to construct a building or carry out works (to construct a building exceeding 7 metres in height, to construct an outbuilding exceeding 120 square metres, earthworks exceeding 1 metre and removal of vegetation);
- Pursuant to Clause 52.17 Native Vegetation, a permit is required to lop, destroy or remove native vegetation.

Public Notification

The application has been advertised pursuant to Section 52 of the Planning and Environment Act 1987, by:

- Sending notices to the owners and occupiers of adjoining and nearby land; and
- Placing a sign on site.

The notification has been carried out correctly, and the statutory declaration has been submitted to Council on 25th May 2022.

Council has received no submissions at the time of writing this report.

Referrals

External Referrals

Referrals/ Notice	Referral Authority	Brief summary of response
S.55	Fire Rescue Victoria (Country Fire Authority)	No objection, subject to conditions.
S.55	DELWP	No objection, subject to conditions

Internal Referrals

Internal Council Referral	Advice/ Response/ Conditions
Environment	Unsupportive of the proposal.
Engineering	No objection, subject to conditions



Discussion

The application has been assessed against the guidelines and strategies of the relevant state and local policy, the applicable zones and overlays, as well as the relevant particular and general provisions of the Cardinia Planning Scheme.

On balance, the proposal does not appropriately respond to the decision making considerations of the Cardinia Planning Scheme, and as such it is recommended that the application be refused.

In coming to this decision, Council Officers have used the decision making tools available by identifying and then assessing the main considerations for an application of this nature as follows:

- How does the proposal respond to the Rural Conservation Zone?
- How does the proposal respond to bushfire risk and the Bushfire Management Overlay?
- How does the proposal respond to Environmental Significance Overlay, and is the proposed vegetation impact acceptable?
- Is the application supported by Planning Policy Framework and Local Planning Policy Framework provisions?
- Is the application supported by any other relevant General / Particular provisions of the Cardinia Planning Scheme that apply to the proposal?
- How does the proposal respond to the Decision Guidelines of the Cardinia Planning Scheme?

As a number of these considerations have overlapping metrics, this assessment should be read in full as not all matters are repeated under every relevant section.

Rural Conservation Zone

The need for a planning permit is triggered and needed to both use the land, as well as to undertake works for this application. As such, alignment with the purposes and decision guidelines of the Rural Conservation Zone (RCZ) is a critical element in determining the suitability of this proposal as there is no 'as of right' permissions allowing the land to be used for residential purposes.

Use of land is guided by the purposes of the RCZ, which are:

- To implement the Municipal Planning Strategy and the Planning Policy Framework.
- To conserve the values specified in a schedule to this zone.
- To protect and enhance the natural environment and natural processes for their historic, archaeological and scientific interest, landscape, faunal habitat and cultural values.
- To protect and enhance natural resources and the biodiversity of the area.
- To encourage development and use of land which is consistent with sustainable land management and land capability practices, and which takes into account the conservation values and environmental sensitivity of the locality.
- To provide for agricultural use consistent with the conservation of environmental and landscape values of the area.
- To conserve and enhance the cultural significance and character of open rural and scenic non urban landscapes.

Additionally, Schedule 2 to the RCZ has listed 'Conservation Values' for the:

 Protection and conservation of the environmental values and landscape qualities of the land, including habitat of botanical and zoological significance, and the conservation of natural resources, including native vegetation, waterways and soils.



To summarise and paraphrase the relevant purposes and values, the core reason to identify areas as RCZ land is to protect and enhance the natural environment from unnecessary impacts, and to ensure that any development proposed has merit to allow for continued environmental protection and enhancement.

Whilst a single dwelling on a lot can be considered a relatively 'minor' use, it is more so important to consider the impact upon the land to allow for the dwelling to be constructed and then used on an ongoing, permanent basis.

The dwelling, outbuilding, accessways and effluent area will remove or modify a total of 1.024ha of land, with a minimum of 92 trees to be removed and an unknown quantity of groundcovers, herbs and flowers to be removed.

The level of removal needed to allow for the use and development of the land for a dwelling – at a simplistic level – does not then seek to conserve or protect the vegetation on the site. Any argument or consideration as to the percentage amount of vegetation to be impacted is not overly relevant when the amount to be lost is so substantial.

Council Officers have raised concerns with the amount of vegetation to be impacted (tied to the purposed of the RCZ) and recommended alternate locations for the dwelling, outbuilding and effluent area be explored, however the applicant has chosen to proceed as per the plan set and documentation subject to this assessment.

Further, the application is not supported by any Land Management Plan or similar which would otherwise potentially identify the landowners intentions to sustainably manage the land moving forward. Based on the material submitted, the application merely seems to provide for a rural living / hobby farm development within an area that seeks to protect, enhance and conserve the environment. These two elements do not necessarily mix.

Upon determining that the application does not appropriately respond to the purposes and values sought for the RCZ and the subject site, Council is required to consider the decision guidelines as listed within Clause 35.06-6 of the RCZ. These decision guidelines are categorised under a number of sub-headings including General Issues, Rural Issues, Environmental Issues, Accommodation Issues and Design and Siting Issues. An assessment of these themes is provided below:

General issues

- The Municipal Planning Strategy and the Planning Policy Framework.
- Any Regional Catchment Strategy and associated plan applying to the land.
- The capability of the land to accommodate the proposed use or development.
- How the use or development conserves the values identified for the land in a schedule.
- Whether use or development protects and enhances the environmental, agricultural and landscape qualities of the site and its surrounds.
- Whether the site is suitable for the use or development and the compatibility of the proposal with adjoining land uses.

Assessment: The Land Capability Assessment provided with the application identifies that the land is capable of handling an effluent system, however a 540m2 area of dense vegetation is required to be cleared (with the under story significantly modified) to accommodate the system. The application material submitted does not identify any proposed enhancements to the environment, and as such results in net negative impacts.

Rural issues

- The environmental capacity of the site to sustain the rural enterprise.
- The need to prepare an integrated land management plan.



- The impact on the existing and proposed infrastructure.
- Whether the use or development will have an adverse impact on surrounding land uses.

Assessment: Whilst a number of surrounding lots are subject to dwellings and/or farming/agricultural pursuits, these sites have been subject to historical partial clearing to allow for such developments. The key difference with the proposal at hand is that permission is required to further alter over 1ha of diverse indigenous vegetation.

The proposed single dwelling is unlikely to adversely impact surrounding land uses.

Environmental issues

- An assessment of the likely environmental impact on the biodiversity and in particular the flora and fauna of the area.
- The protection and enhancement of the natural environment of the area, including the retention of vegetation and faunal habitats and the need to revegetate land including riparian buffers along waterways, gullies, ridgelines, property boundaries and saline discharge and recharge areas.
- How the use and development relates to sustainable land management and the need to
 prepare an integrated land management plan which addresses the protection and
 enhancement of native vegetation and waterways, stabilisation of soil and pest plant and
 animal control.
- The location of on site effluent disposal areas to minimise the impact of nutrient loads on waterways and native vegetation.

Assessment: The provided Biodiversity Impact Assessment prepared on behalf of the applicant identifies that the site is rich in biodiversity and environmental value, highlighting that the majority of the canopy vegetation is Eucalyptus fulgens (Green Scentbark) and Eucalyptus radiata (Narrow-Leaved Peppermint), with a 'diverse' understory dominated by native grasses, herbs and groundcovers. Further, the report identifies it likely that the site is home to a number of protected floral species and that the site is suitable habitat to a number of indigenous faunal species.

The report concludes (in summary) that:

- The site has not been subject to development, and has generally been maintained as native vegetation
- The surrounds include a mosaic of farmland and retained vegetation
- The proposal will "result in the loss of a total extent of 1.024 hectares of native vegetation"
- Whilst the development results in the loss of vegetation and habitat, connectivity for species will remain
- The removal of vegetation is required to achieve the required defendable space for the dwelling, however it is unlikely that the development would result in the loss of any ecological communities

Accommodation issues

- Whether the dwelling will result in the loss or fragmentation of productive agricultural land.
- Whether the dwelling will be adversely affected by agricultural activities on adjacent and nearby land due to dust, noise, odour, use of chemicals and farm machinery, traffic and hours of operation.
- Whether the dwelling will adversely affect the operation and expansion of adjoining and nearby agricultural uses.
- The potential for accommodation to be adversely affected by vehicular traffic, noise, blasting, dust and vibration from an existing or proposed extractive industry operation if it is located within 500 metres from the nearest title boundary of land on which a work authority has been applied for or granted under the Mineral Resources (Sustainable Development) Act 1990.



Assessment: The proposed dwelling will not fragment agricultural land as the site is heavily covered by indigenous flora, making it unviable for productive agricultural practices. It is also unlikely that the single dwelling will impact upon adjoining or nearby land uses due to the existing mosaic of farm land intermixed with dwellings and dense vegetation.

Design and siting issues

- The need to minimise any adverse impacts of siting, design, height, bulk, and colours and materials to be used, on landscape features, major roads and vistas.
- The location and design of existing and proposed infrastructure services which minimises the visual impact on the landscape.
- The need to minimise adverse impacts on the character and appearance of the area or features of archaeological, historic or scientific significance or of natural scenic beauty or importance.
- The location and design of roads and existing and proposed infrastructure services to minimise the visual impact on the landscape.
- The need to locate and design buildings used for accommodation to avoid or reduce the
 impact from vehicular traffic, noise, blasting, dust and vibration from an existing or proposed
 extractive industry operation if it is located within 500 metres from the nearest title boundary
 of land on which a work authority has been applied for or granted under the Mineral
 Resources (Sustainable Development) Act 1990.

Assessment: Whilst the dwelling has a relatively large footprint, it is of an appropriate design seeking to minimise any perceived impact to the public realm or adjoining properties as it will be screened appropriately due to required cut/fill and vegetation screening.

The extensive vegetation removal required to facilitate for the effluent envelope is of concern, lending an argument to the consideration that not every site is suitable for appropriate development.

In short, the above assessment identifies that the proposal will negatively impact on the environment. If the site was set aside for residential purposes such as a residential zone, the impact may be assessed differently. However the assessment before Council is for a site within the Rural Conservation Zone which first and foremost seeks to protect and enhance vegetation and landscape.

It is considered that more appropriate designs or siting of built form are possible on the site which may reduce the scar upon the landscape compared with this proposal. However, Council are not assessing a site within a different zone, or a differing design or siting. Council are required to form a position on the application at hand, and in this instance the proposal does not appropriately respond to the purposes or decision guidelines of the Rural Conservation Zone.

Bushfire Risk and the Bushfire Management Overlay

Prior to assessing bushfire particulars in detail, it is noted that Fire Rescue Victoria (formally Country Fire Authority) has been referred the application and provided consent, subject to conditions to be placed on any permit issued. This consent indicates that Fire Rescue Victoria has assessed the Bushfire Management Plan provided by the applicant which is deemed to be appropriate and meets the numerical and policy requirements to provide defendable space and ensure risk to life is deemed 'acceptable'.

However, it is important to balance this response against the wider policy provisions associated with bushfire risk.

The Bushfire Management Overlay includes the following purposes:

To implement the Municipal Planning Strategy and the Planning Policy Framework.



- To ensure that the development of land prioritises the protection of human life and strengthens community resilience to bushfire.
- To identify areas where the bushfire hazard warrants bushfire protection measures to be implemented.
- To ensure development is only permitted where the risk to life and property from bushfire can be reduced to an acceptable level.

In response to some of these purposes, it is noted that subject to the removal of vegetation the risk to life and property can be deemed acceptable. However, this must be balanced versus the value of the vegetation to be removed, as well as the zoning of the land as assessed above.

There are vast opportunities to use and/or develop land for a dwelling within the Cardinia municipality, and it not deemed appropriate to subject existing, valued vegetation to removal to justify/quantify 'acceptable' levels of risk for a dwelling when it is likely there are other opportunities to site the dwelling to a) reduce vegetation removal and b) result in lesser bushfire risk. This 'balance' is specifically stated at Clause 71.02-3 which states:

Planning authorities and responsible authorities should endeavour to integrate the range of

policies relevant to the issues to be determined and balance conflicting objectives in favour of net community benefit and sustainable development for the benefit of present and future

generations. However in bushfire affected areas, planning authorities and responsible authorities must prioritise the protection of human life over all other policy considerations.

In consideration of bushfire risk, there is no 'net community benefit' as a result of the proposal, as the only evident benefit is to that of the applicant being able to develop the land for a dwelling. Further, whilst the application is able to meet distance and vegetation thresholds to reach the relevant bushfire attack level rating, the application fails to respond appropriately to supporting Planning Policy Framework such as Clause 13.02-1S which seeks "to strengthen the resilience of settlements and communities to bushfire through risk-based planning that prioritises the protection of human life." This is expanded on at the Local Planning Policy Framework level, noting that the objective of Clause 21.02-4 Bushfire Management is "to recognise that areas in the municipality are prone to bushfire and to minimise the potential risk to life, property and the environment."

The area is subject to well-known bushfire events (Ash Wednesday, 1983), and a number of 'credible bushfire scenarios' are discussed at length within the provided Bushfire Management Assessment. It is additionally concerning that the closest Neighbourhood Safer Place is the Mountain Road Reserve Indoor Sports Complex, which is located 16km / 20 minute drive (in 'normal' conditions) and the report identifies it may be safer to exit the site in the opposite direction of the designated Safer Place.

Provision of a dwelling in this location results in an additional risk to life and property, regardless as to whether the threshold requirements are met in relation to a bushfire attack level rating. Compounding the fact that substantial vegetation is proposed to be removed to accommodate the development, it is considered the proposal fails to appropriately minimise bushfire risk as the risk is unnecessary when considering and balancing the sites existing ecological benefits and purposes of the zone.

Vegetation and environmental impacts and the Environmental Significance Overlay



Please refer to the response and assessment to the Rural Conservation Zone, which discusses a number of environmental matters at length. In addition, consideration of environmental impacts is assessed under the Environmental Significance Overlay.

Prior to discussing these matters further, it is noted that DELWP have consented to the proposal, noting the application has 'satisfied the information requirements of Clause 52.17 Native Vegetation.' It is noted the DELWP referral response highlights that "the proposed development and use may reasonably satisfy the objectives of this clause subject to the implementation of a CEMP and ILMP (or equivalent) that ensures the protection and enhancement of retained native vegetation, faunal habitats, and waterways across the property" however no Land Management Plan has been provided as part of the application to assess or rely on. Notwithstanding, a wider assessment of vegetation and biodiversity matters is required.

The purposes of the Environmental Significance Overlay (ESO) are:

- To implement the Municipal Planning Strategy and the Planning Policy Framework.
- To identify areas where the development of land may be affected by environmental constraints.
- To ensure that development is compatible with identified environmental values.

Schedule 1 to the ESO regards "Northern Hills" and provides the following statement and objectives:

Statement: The hills to the northern part of the municipality (generally to the north of the Princes Highway) is an area with significant landscape and environmental values. The area is characterised by a geology of Devonian Granitic and Sulrian Sediment origin, moderate to steep slopes, and areas of remnant vegetation. These characteristics contribute to environmental values including landscape quality, water quality, and habitat of botanical and zoological significance. These characteristics are also a significant factor in terms of environmental hazards including erosion and fire risk.

The vegetation supports the ecological processes and biodiversity of this area by forming core habitat areas within a complex network of biolink wildlife corridors. Sites containing threatened flora and fauna are defined as being of botanical and zoological significance. Development within and around these sites need to be appropriately managed to ensure the long term protection, enhancement and sustainability of these ecological processes and the maintenance of biodiversity.

Environmental Objectives:

- To protect and enhance the significant environmental and landscape values in the northern hills area including the retention and enhancement of indigenous vegetation.
- To ensure that the siting and design of buildings and works does not adversely impact on environmental values including the diverse and interesting landscape, areas of remnant vegetation, hollow bearing trees, habitat of botanical and zoological significance and water quality and quantity.
- To ensure that the siting and design of buildings and works addresses environmental hazards including slope, erosion and fire risk, the protection of view lines and maintenance of vegetation as the predominant feature of the landscape.
- To protect and enhance biolinks across the landscape and ensure that vegetation is suitable for maintaining the health of species, communities and ecological processes, including the prevention of the incremental loss of vegetation.'



It is therefore determined by the ESO1 that:

- The site is within a location of significant landscape and environmental value
- The site is subject to slope and areas of remnant vegetation, contributing to the environmental value
- The slope and vegetation presents fire risk, yet supports ecological processes, habitat and biodiversity
- Development should protect, enhance and maintain the ecological processes, habitat and biodiversity
- Use and development should be supported where the environmental significance is protected and enhanced.

Noting the proposal seeks to remove 92 trees and modify over one hectare of land inclusive of canopy vegetation and groundcovers, the proposal does not appropriately respond to the relevant purposes and decision guidelines.

Council's Environmental Department is also unsupportive of the proposed level of removal and associated environmental impacts. Reasons for concern regard:

- Throughout the application process and concerns being raised from Council's initial
 assessment, there has not been any reduction in the defendable space area and
 associated vegetation impacts. This could/should have been investigated and
 addressed to respond appropriately to the need to seek to avoid and minimise
 removal.
- The extent of vegetation removal remains an unacceptable loss of biodiversity in a Rural Conservation Zone that prioritises the retention of conservation values and does not have an inherent right to construct a dwelling.
- There has not been any reduction in the impacts to Eucalyptus fulgens, a listed threatened species under the Flora and Fauna Guarantee Act that is protected under ESO1.
- The Environment Unit query and disagree with the low habitat hectare score of 56/100 allocated to the high-quality vegetation present on this property.
- Some of the characteristic species of the EVC benchmark were missed in the initial flora survey, which could be influencing the outcome of some habitat hectare scores.
- The slashed area along the western boundary includes native vegetation over 25% cover (definition of a patch) and must therefore be included in the extent of native vegetation.
- Environment considers that the fragmentation impacts to landscape connectivity are significant.

No specific protection measures or ongoing enhancement of the site has been proposed, and no other development exist on site that would result in a more negligible impact.

Response to Planning Policy Framework and Local Planning Policy Framework

The proposal responds appropriately to some relevant policies, however does not appropriately respond to all relevant policies.

Clause 11.01-1S Settlement seeks to facilitate for sustainable growth and development, to deliver choice and opportunity through a network of settlements. Specific strategies expand on this objective further, highlighting main considerations to provide for settlement opportunities in appropriate locations within settlement boundaries or well serviced areas, to result in balanced land use and development outcomes that enhance and contribute to settlements and landscapes, to limit urban sprawl among other things.



Clause 12.01 Environment states that "planning should help to protect the health of ecological systems and the biodiversity they support (including ecosystems, habitats, species and genetic diversity) and conserve areas with identified environmental and landscape values." Clause 12.01-1S Protection of Biodiversity expands on this, with an objective "to protect and enhance Victoria's biodiversity" with associated strategies to take into account cumulative environmental impacts and support development that actively enhances habitat. Clause 12.01-2S Native Vegetation Management also seeks to "ensure that there is no net loss to biodiversity as a result of the removal, destruction or lopping of native vegetation" supported by strategies to seek to avoid or minimise removal of native vegetation. These clauses link to Clause 12.05-2S Landscapes which seeks to "protect and enhance significant landscapes and open spaces that contribute to character, identity and sustainable environments" with identified strategies to ensure development does not detract from significant landscapes, improve landscape qualities and environmental performance, and to recognise the landscape as a fully functioning system.

Clause 13 Environmental Risks and Amenity identifies that Planning should identify, prevent and minimises risk to the environmental and human life via land use compatibility and effective controls to prevent and mitigate risk, and that any development or mitigation is not to the detriment of the environmental and natural processes. Additionally, Clause 13.02-1S Bushfire Planning seeks to "strengthen the resilience of settlements and communities to bushfire through risk-based planning that prioritises the protection of human life" as identified within the 'bushfire' assessment section of this report.

Clause 15 Built Environment seeks for planning to promote excellence in the built environment, and ensuring that built form minimises detrimental impacts on the built and natural environment. Clause 15.01 Built Environment expands in greater detail, noting an objective to "create urban environments that are safe, healthy, functional and enjoyable and that contribute to a sense of place and cultural identity" with a number of supporting strategies such as seeking for development to respond to the surrounding natural features and landscape and to avoid detrimental impacts to the natural and built form. Clause 15.01-6S Design for Rural Areas also seeks for development to respect "valued areas" and rural character.

Clause 16 Housing identifies that "planning should provide for housing diversity, and ensure the efficient provision of supporting infrastructure" in appropriate locations. This is further substantiated at Clause 16.01 which discusses housing supply and the need to provide for diverse, well serviced and located residential housing, as well as rural residential development and the need to "identify land suitable for rural residential development" that does not result in environmental impacts to "existing landscape values."

Many Local Planning Policy Framework considerations expand on the above.

Clause 21.02 Environment is expanded upon at Clause 21.02-2 Landscape which identifies key issues as the need to protect significant landscapes, and noting the pressures to develop land in locations of high value. Additionally, Clause 21.02-3 Biodiversity acknowledges that the municipality is known to contain state and nationally significant species, and that:

The decline and fragmentation of habitats resulting in the loss of biodiversity is a key issue. Over 75% of the native vegetation in Cardinia Shire has been cleared leaving those areas of remnant vegetation of particular significance and value in terms of maintaining biodiversity within the Municipality.

Supporting objectives to ensure appropriate maintenance of biodiversity in areas of significance include seeking to achieve no net less on quantity and quality of vegetation, as well the need to maintain and enhance the diversity of indigenous habitats and species.



Additionally, Clause 21.02-4 regards bushfire management which has been assessed within the 'bushfire' assessment section of this report.

Clause 21.03-4 Rural Townships identifies the need to appropriately plan housing and development having regard to environmental and servicing constraints with a number of strategies listed. Additionally, Clause 21.03-5 Rural Residential and Rural Living Development further seeks to ensure that environmental impacts of rural residential and rural living developments are considered.

Clause 21.07 Local Areas also includes an assessment of Beaconsfield Upper, however it is noted the site is not located within the township boundary.

In response to the Planning Policy Framework, it is considered that:

- The site is not located in an existing serviced settlement, which by itself does not mean a permit could not be granted, however layered with other policy considerations (bushfire, environment impacts) is not appropriate in this instance
- A substantial impact to the environment is a result of the proposal in an area with
 identified significant values as per the applicable ESO. Whilst offsets would apply for
 removal of some vegetation, consideration as to whether the proposal has sought to
 'avoid' or 'minimise' vegetation impacts must be applied. The application does not
 seek to protect, nor enhance the landscape. The provided Biodiversity Report identifies
 a rich, diverse landscape which is to be unnecessarily impacted within a Rural
 Conservation Zone for the purpose of a dwelling.
- Further to the previous sections of this report relating to bushfire, it is considered the
 proposal presents an unnecessary risk and that mitigation measures are to the
 detriment of the environment.
- The proposed dwelling and outbuilding are appropriately designed from a built form perspective, providing attractive built form with materials and styles not uncommon for the area. However, the siting of the built form (and associated need to remove over 1ha of vegetation) does not avoid detrimental impacts to natural systems.
- The dwelling results in environmental impacts to an existing valued landscape, and on balance it is considered that this particular site is not suitable for rural residential development due to the required environmental impacts resulting from the proposed dwelling.

Based on the above, it is determined that the proposal does not appropriately respond to a number of policies.

Response to General and Particular Provisions

Three provisions apply which are all intrinsically linked, being Clause 52.12 Bushfire Protection Exemptions, Clause 52.17 Native Vegetation and Clause 53.02 Bushfire Planning.

<u>Clause 52.12 Bushfire Protection Exemptions</u> provides relevant exemptions for vegetation removal (except for canopy trees) within 50m of a dwelling. As such, vegetation removal requirements regard the large scattered trees which have a modelled Strategic Biodiversity Score of 0.401.

<u>Clause 52.17 Native Vegetation</u> seeks to ensure that there is no net loss to biodiversity as a result of the removal, destruction or lopping of native vegetation in accordance with the *Guidelines for the removal, destruction or lopping of native vegetation (Department of Environment, Land, Water and Planning, 2017).* Pursuant to Clause 52.17-1, **a permit is required** to remove, destroy or lop native vegetation.

A total of 1.019ha is proposed to be disturbed, including the removal of 92 trees. The application material includes a Native Vegetation Removal Report for the 1.019ha of disturbed land via the



Detailed Assessment Pathway. The resulting offset is 0.642 general habitat units within a minimum strategic biodiversity score of 0.401.

Clause 53.02 Bushfire Planning is also relevant which seeks to ensure that "the development of land prioritises the protection of human life and strengthens community resilience to bushfire." The Clause provided a number of measures and guidelines to meet, which the application material has suitably responded to.

Clause 65 Decision Guidelines

The Decision Guidelines at Clause 65 of the Cardinia Planning Scheme have been captured at various chapters of this report. The proposal is not deemed to result in an appropriate response.

The proposal has similar traits to recent VCAT determinations such as *Bucci v Cardinia SC [2022, VCAT113]* for 369 Paternoster Road, Cockatoo which regarded the development of land for a dwelling within a Rural Conservation Zone, Environmental Significance Overlay and Bushfire Management Overlay on a heavily vegetated site.

Whilst each site and proposal should be assessed on its merits, policy considerations are similar to the application at hand.

In the instance of Bucci V Cardinia SC, the vegetation to be removed regarded 0.542 hectares.



Figure 7 - Aerial imagery of the site subject to VCAT determination Bucci V Cardinia SC

In coming to the determination to affirm Council's decision to refuse the planning application, the Member stated:

33 I note that there is no permit trigger in the RCZ1 for vegetation removal but the purpose and decision guidelines of the RCZ refer to how a proposal will impact on the natural environment and landscape. A permit for vegetation removal is required under other provisions but there is an obvious interrelationship between those and the purpose and decision guidelines of the RCZ.

34 Even if a permit was not required for vegetation removal under any provision of the planning scheme, but vegetation removal was still required in order to establish the dwelling, the impact of vegetation removal would still be a relevant consideration under the RCZ1, given its purposes and decision guidelines.



- 35 The applicant said that there are competing policies at play but that the weighting lands on the side of an acceptable outcome being achieved.
- 36 The fact that a dwelling is a section 2, or permit required, use, does not imply that a permit will or should be granted. Further, the inclusion of decision guidelines in the RCZ specifically relating to dwellings is not affirmation of any encouragement for a dwelling on this site.
- 37 The applicant also relied on the circumstances of the surrounding area, and in particular the existence of dwellings on at least 8 of the other 9 lots in the original subdivision through which this site was created, as support for the proposition it put forward that the establishment of a dwelling on the review site is "the missing tooth in the smile" and would have negligible impact on the character of the area. It was also submitted that the proposed is classified as 'rural living' which is recognised as being an in-demand type of housing that is to be provided for.
- 38 In my view, there is very limited weighing of so-called 'competing policies' required. The provision of diverse and affordable housing as one of the factors weighing in favour of the proposal is quite a stretch in my view. The diverse and affordable housing policies of the planning scheme also have to be viewed through the lens of accompanying policy, such as those relating to establishment of housing in existing or identified settlements. Further, the provision of rural living housing is something which the planning scheme seeks to provide in a coordinated and planned manner, rather than through provision of dwellings on individual vacant lots, in non-urban areas.
- 39 Alternatively, there is little in the planning scheme that lends support to a proposal for a dwelling on this land, where such a large extent of the existing vegetation on the land is required to be removed to facilitate it.
- 40 I am not persuaded that the removal of such a large extent of vegetation is an acceptable outcome in the RCZ. The RCZ seeks to retain and enhance the natural qualities of the land and the review site is in an area of identified significant landscape and environmental qualities, owing to the fact that the ESO1 wholly affects the site.
- 41 Whilst the proposed dwelling is to be located in an area of the review site that is somewhat cleared of vegetation, the proposal still necessitates a substantial amount of the on-site vegetation to be removed.
- 42 Although when viewed on a broader scale the loss of the vegetation proposed to be removed may be relatively minimal, in my view what the planning scheme is seeking is to avoid these types of outcomes, given cumulative impacts are to be considered and vegetation and areas of biodiversity are sought to be protected, conserved and enhanced. The proposed loss of the vegetation, which is necessitated by the establishment of a dwelling, in my view, is inconsistent with what the planning scheme is seeking to achieve.
- 43 The RCZ and accompanying policy seek that land within the RCZ be conserved, protected and enhanced in terms of environmental, landscape and biodiversity outcomes. This proposal does not achieve those outcomes due to the extent of vegetation removal and including the impact this would have on the landscape and visibility of that in the surrounding area. I find that the proposal is in fact an adverse outcome when tested against the relevant considerations. The proposed removal of vegetation from the site does not protect and enhance natural resources and the biodiversity or the landscape qualities of the area.



44 Whilst I have some sympathy for the applicant with respect to the argument that this is the last lot of the original subdivision to remain vacant and most others contain a dwelling, to give this argument any weight would be to ignore the role of the decision maker in administering the planning scheme. I find that there is no part of the planning scheme that I can give any weight to in support of the proposal on such grounds. This may seem unfair and unjust; however, it also has to be recognised that this is not residentially zoned land, where a substantial amount of vegetation needs to be removed for the proposed dwelling and the other existing dwellings referred to have existed for many years.

45 For these reasons I find that the proposal is not an acceptable outcome on this site under the provisions of the RCZ1.

This decision provides guidance and confirmation as to the assessing Officer's position on the application.

Conclusion

Not every site is appropriate for development. The site is heavily constrained, and the proposal greatly impacts vegetation on the site to an unacceptable level which does not accord with the relevant Planning Policy.

As such, the application should be refused.

Reasons for Refusal

- 1. The proposal does not respond to the purposes or decision guidelines of Clause 35.06 Rural Conservation Zone and Schedule 2 Conservation Values.
- The proposal results in unnecessary bushfire risk, pursuant to Clause 44.06 Bushfire
 Management Overlay and associated Planning Policy and Local Planning Policy Framework
 provisions and is not a solely appropriate planning justification for the required vegetation
 removal.
- 3. The proposal does not respond to the statement of significance, environmental objectives or decision guidelines of Clause 42.01 Environmental Significance Overlay and Schedule 1 Northern Hills.
- 4. The proposal does not adequately respond to the decision guidelines of Clause 52.17 Native Vegetation (and results in significant habitat destruction of an endangered species (Eucalyptus Fulgens), registered under the Flora and Fauna Guarantee Act 1988 threatened species list).
- 5. The proposal does not appropriately respond to a number of visions, strategies and objectives of Clause 11 Settlement, Clause 12 Environmental and Landscape Values, Clause 13 Environmental Risks and Amenity, Clause 15 Built Environment and Heritage, Clause 16 Housing, Clause 21.02 Environment, Clause 21.03 Settlement and Housing and Clause 21.07 Local Areas Hills Region.



Resolution

Moved Cr Owen, seconded Cr Cameron.

That Planning Permit Application T210561 for the Use and Development of the Land for a Dwelling and Outbuilding and the Removal of Vegetation at Crown Allotment 57 Section C Parish of Gembrook, 31 Walford Road, Beaconsfield Upper, be approved, and a Notice of Decision to Grant a Permit be issued subject to the following conditions:

Prior to commencement of the dwelling

- Prior to the commencement of the dwelling and removal of native vegetation, plans or documents to the satisfaction of the Responsible Authority must be submitted to and approved by the Responsible Authority. Once approved, the plans will be endorsed to form part of the permit.
 - a. Amended development plans to include external colour and material schedules.
 - b. Amended dwelling elevation plans to dimension the extent of all cut and/or fill earthworks on each elevation drawing.
 - c. Integrated Land Management Plan and Construction Environmental Management Plan in accordance with condition 3 and 5.

Vegetation Offsets

- 2. Before any native vegetation is removed, to offset the removal of 1.024 hectares of native vegetation, the permit holder must secure a native vegetation offset in accordance with the *Guidelines for the removal, destruction or lopping of native vegetation* (DELWP 2017) as specified below:
 - a. A general offset of 0.369 general habitat units:
 - i. located within the Port Phillip and Westernport CMA boundary or the Cardinia Shire municipal district; and
 - ii. with a minimum strategic biodiversity score of at least 0.401.
 - b. Evidence that the required offset has been secured must be provided to the satisfaction of the Responsible Authority. This evidence is one or both of the following:
 - i. an established first party offset site including a security agreement signed by both parties, and a management plan detailing the 10 year management actions and ongoing management of the site. The applicant must provide the annual offset site report to the Responsible Authority by the anniversary date of the execution of the offset security agreement, for a period of 10 consecutive years. After the tenth year, the landowner must provide a report at the reasonable request of a statutory authority.

AND/OR

- ii. credit extract(s) allocated to the permit from the Native Vegetation Credit Register. A copy of the offset evidence will be endorsed by the Responsible Authority and form part of this permit.
- 2. Within 30 days of endorsement of the offset evidence by the Responsible Authority, a copy of the endorsed offset evidence must be provided to Planning Approvals at the Department of Environment, Land, Water and Planning.



Integrated Land Management Plan

- 3. Prior to the commencement of works, an *Integrated Land Management Plan* must be submitted to and approved by the Responsible Authority. When approved the plan will be endorsed and form part of the permit. The *Integrated Land Management Plan* must include:
 - a. A site plan that shows the division of the site generally into Domestic Zones (including defendable space) and the remainder of the land into Conservation Zones.
 - b. The delineation of the Conservation Zone and location and type of any internal fencing or markers to establish the various zones.
 - c. Show individual plants and/or areas of all high threat weeds described in the flora and fauna assessment
 - d. Conservation Zones must be clearly defined as a no-go area during any construction works on the property.
 - e. Details of the management of domestic pets (cats and dogs) within the Domestic Zone, and to be excluded from the Conservation Zone.
 - f. Provide a works program that that details the following:
 - i. The Conservation Zone clearly defined as a no-go area during any construction works on the property.
 - ii. No vehicles or machinery to enter the Conservation Zone.
 - iii. Retain all standing trees (dead and alive) within the Conservation Zone.
 - iv. Allow understorey and canopy species to regenerate within the Conservation Zone
 - v. That all soil and/or vegetation disturbance or stockpiling is restricted to the area defined as the Domestic Zone.
 - vi. The restriction preventing any hooved animals entering the Conservation Zone.
 - vii. Details of the management of domestic pets (cats and dogs) within the Domestic Zone, and to be excluded from the Conservation Zone.
 - viii. Where fences are used to keep domestic animals out of the Conservation Zone, they must be installed at least 4 metres away from the boundary of the conservation zone to avoid introducing a fence exemption.
 - ix. The protection of hollow bearing trees and limits on collection of firewood to personal use only. Firewood is only to be collected from the Domestic Zone and not from the Conservation Zone.
 - x. Details of the management of chemical and nutrient run-off from Domestic and Rural Zones to ensure it will not impact the Conservation Zone where downslope of the Domestic and Rural Zones to avoid indirect impacts to native vegetation on this property and adjacent properties.
 - xi. Control all high threat weeds identified in the flora and fauna assessment to less than 1% cover.
 - g. Ensure compliance with condition 19, 21 and 22.
- 4. All works as per the endorsed Integrated Land Management Plan must be implemented within twelve (12) months of completion of development, with ongoing management works carried out in perpetuity.



Construction Environmental Management Plan

- 5. Prior to commencement of any works, a site-specific Construction Environmental Management Plan (CEMP) to the satisfaction of the Responsible Authority must be submitted to and approved by the Responsible Authority. When approved the CEMP will be endorsed and will form part of the permit. All works must be undertaken in accordance with the approved CEMP. The CEMP must address all environmental values and include:
 - a. Site plan that shows the following:
 - i. Location and identifying numbers of all trees and understorey vegetation to be retained.
 - ii. Location of hollow bearing trees and threatened flora, which are to be protected as no-go zones for the duration of works.
 - iii. Location of tree protection fencing at the boundary of tree protection zones for all trees to be retained and the boundary of all patches of understorey vegetation to be retained.
 - iv. Location of Conservation Zones as shown in the endorsed Integrated Land Management Plan, which are to be protected as no-go zones for the duration of works.
 - v. Location of materials, stock piling and vehicle access, which must not encroach into any tree protection zones or no-go zones for the duration of works.
 - b. Before works start, to the satisfaction of the Responsible Authority:
 - i. The boundary of the defendable space area must be clearly marked onsite with rocks, bollards, star pickets or similar.
 - ii. Areas outside the defendable space area are to be marked as no-go zones.
 - iii. All trees approved for removal must be clearly demarcated from trees approved for retention, using barricade tape or similar.
 - iv. A fence must be erected around any tree and patch of vegetation shown for retention on the endorsed plan. This fence will protect the trees by demarcating the Tree Protection Zone (TPZ) and must be erected at a radius of 12 x the diameter at the height of 1.3 metres to a maximum of 15 metres but no less than 2 metres from the base of the trunk of the trees, excepting the approved area of encroachment for construction as shown on endorsed plans to the satisfaction of the Responsible Authority. The protection fence must be constructed of chain mesh or similar to the satisfaction of the Responsible Authority. The protection fence must remain in place until all works are completed to the satisfaction of the Responsible Authority. Except with the written consent of the Responsible Authority, within the TPZ, the following are prohibited:
 - Vehicular access.
 - Trenching or soil excavation.
 - Storage or dumping of any soils, materials, equipment, vehicles, machinery or waste products.
 - Entry and exit pits for underground services.
 - Any other actions or activities that may result in adverse impacts to retained native vegetation.



- v. Ground protection measures in accordance with Australian Standard AS4970-2009 Protection of trees on development sites must be installed along the driveway where there is encroachment of tree protection zones for any tree shown for retention on the endorsed plans to the satisfaction of the Responsible Authority. Ground protection measures must remain in place until all works are completed to the satisfaction of the Responsible Authority. Ground protection measures include:
 - Permeable membrane such as geotextile fabric beneath a 100 mm thick layer of mulch; or
 - Crushed rock below rumble boards. Rumble boards must be a suitable thickness to prevent soil compaction and root damage and strapped together to prevent movement.
- 6. Prior to commencement of any works, all contractors are to be provided a hard copy of the CEMP and to undertake a pre-construction induction for significant fauna and flora species, by a site supervisor or suitably qualified ecological consultant.
- 7. For the duration of any tree removal works or pruning of tree limbs with hollows or that are over 30cm diameter, a qualified zoologist or registered wildlife carer must be present onsite to manage any displaced native fauna.

General

- 8. The buildings and works as shown on the approved plans, must not be altered or modified without the consent in writing of the Responsible Authority.
- 9. Once the development has commenced, it must be completed to the satisfaction of the Responsible Authority.
- 10. Before the development is occupied:
 - a. The vehicle crossing as shown on the approved plans must be constructed in accordance with the approved plans and to the satisfaction of the Responsible Authority.
 - b. The dwelling must be connected to reticulated sewerage, if available. If reticulated sewerage is not available, all wastewater from each dwelling must be treated and retained within the lot in accordance with the requirements of the Environment Protection Regulations under the *Environment Protection Act 2017* for an on-site wastewater management system.
 - c. The dwelling must be connected to a reticulated potable water supply or have an alternative potable water supply, with appropriate storage capacity, to the satisfaction of the responsible authority.
 - d. The dwelling must be connected to a reticulated electricity supply or have an alternative energy supply to the satisfaction of the responsible authority.
- 11. The exterior colour and cladding of the development must not result in any adverse visual impact on the environment of the area and all external cladding and trim of the building, including the roof, must be of a non-reflective nature.

Stormwater and earthworks

- 12. Before the development is occupied the vehicle crossing as shown on the approved plans must be constructed in accordance with the approved plans and to the satisfaction of the Responsible Authority. If the construction of the proposed rural vehicle crossing requires the installation of a drainage culvert to the satisfaction of the Responsible Authority
- 13. Sediment control measures must be undertaken during construction to the satisfaction of the Responsible Authority to ensure that the development subject land is adequately



- managed in such a way that no mud, dirt, sand, soil, clay or stones are washed into or allowed to enter the stormwater drainage system.
- 14. All stormwater must be conveyed by means of drains to satisfactory points or areas of discharge approved by the Responsible Authority, so that it will have no detrimental effect on the environment or adjoining property owners.
- 15. Stormwater works must be provided on the subject land so as to prevent overflows onto adjacent properties.
- 16. Earthworks must be undertaken in a manner that minimises soil erosion. Exposed areas of soil must be stabilised to prevent soil erosion. The time for which soil remains exposed and unestablished must be minimised to the satisfaction of the Responsible Authority.
- 17. The slope of batters, both cut and fill, must not exceed 2:1 (horizontal: vertical) or, where this is not practicable, batters must be stabilised by other means to the satisfaction of the Responsible Authority.

Environment

18. The driveway must be constructed from permeable materials such as crushed rock and set above the existing grade to avoid excavation into tree protection zones of trees shown for retention in the endorsed plans.

Mandatory Bushfire Condition

19. The bushfire protection measures forming part of this permit or shown on the endorsed plans, including those relating to construction standards, defendable space, water supply and access, must be maintained to the satisfaction of the responsible authority on a continuing basis. This condition continues to have force and effect after the development authorised by this permit has been completed.

Country Fire Authority

20. Before the development starts, the Bushfire Management Plan Version 1, dated 6 July 2021 and prepared by Nexus Planning must be endorsed by the Responsible Authority. Once endorsed the plan must not be altered unless agreed to in writing by CFA and the Responsible Authority.

DEECA (Formerly Department of Environment Land Water and Planning)

- 21. Before works start, the permit holder must advise all persons undertaking the vegetation removal or works on site of all relevant permit conditions and associated statutory requirements or approvals.
- 22. Within 6 months of the conclusion of the permitted clearing of native vegetation under this permit, the offset requirements can be reconciled with the written agreement of the responsible authority and the Department of Environment, Land. Water and Planning.
- 23. A suitably qualified wildlife handler or zoologist is to be present when felling trees/removing native vegetation, to ensure affected wildlife is not harmed. If displaced wildlife that cannot be relocated on site to an appropriate location away from the construction footprint, or injured wildlife is captured, please contact DELWP on 136 186 for further advice.
- 24. Within the area of native vegetation to be retained and any tree protection zone associated with the permitted use and/or development, the following is prohibited:
 - a. Any vehicle or pedestrian access, trenching or soil excavation, and
 - b. Storage or dumping of any soils, materials, equipment, vehicles, machinery, or waste products, and
 - c. Entry or exit pits for underground services, and



d. Any other actions or activities that may result in adverse impacts to retained native vegetation.

Expiry:

- 25. This permit expires if
 - a. the development does not start within two (2) years; or
 - b. the development is not completed within four (4) years; or
 - the use does not start within two (2) years after the completion of the development;
 or
 - d. the use is discontinued for a period of two (2) years.

In accordance with Section 69 of the *Planning and Environment Act 1987*, an application may be submitted to the Responsible Authority for an extension of the periods referred to in this condition.

Notes:

- A 'Vehicle Crossing Permit' must be obtained from Council prior to the commencement of any works associated with the proposed vehicle crossing.
- Approval to install or alter an onsite wastewater treatment system must be obtained from Council's Health Department.
- A Building Permit may be required before the development commences. For more information, contact Council's Building Department or a Registered Building Surveyor.

DEECA (formerly Department of Environment Land Water and Planning)

 Before any works on public land start, a permit to take protected flora under the Flora and Fauna Guarantee (FFG) Act 1988 may be required. To obtain an FFG permit or further information, please contact a Natural Environment Program officer at the Port Phillip regional office of the Department of Environment, Land, Water and Planning.

Carried.



5.2 Planning Matters VCAT Report

Responsible GM: Lili Rosic
Author: Jason Gilbert

Recommendation(s)

That Council note the report.

Executive Summary

The following list is presented to keep Council informed of applications that are currently the subject of appeals proceedings and recent decisions from the Victorian Civil and Administrative Tribunal (VCAT).

Relevance to Council Plan

5.1 We practise responsible leadership

5.1.1 Build trust through meaningful community engagement and transparent decision-making.

Applications Recently Lodged at VCAT

No new applications recently lodged at VCAT.



Matters Currently the Subject of VCAT Appeal

Hearing Date	App. No.	Address	Proposal	Council Decision	Appealed By	Status
24/11/2022 (3 days)	T210902	13-15 Mahon Avenue Beaconsfield	Buildings and works associated with the construction of thirty-one (31) dwellings	FTD*	Applicant	Awaiting decision
16/12/2022	T200173- 2	Centenary Boulevard, Officer South	Amendments to subdivision to allow staging	FTD*	Applicant	Awaiting decision
TBD	T110588	Centenary Boulevard, Officer South	Declaration and failure to determine two secondary consent applications	FTD*	Applicant	Awaiting decision
20/06/2023	T210885	4 Ann Crescent, Pakenham	Development of the land for four (4) dwellings	Notice of Decision to Grant a Permit	Objector	Awaiting hearing
14/02/2023 (2 days)	GE210868	610 Westernport Road, Lang Lang	Application about interpretation of planning scheme or a permit in relation to land or a particular use or development of land (s149A(1))	N/A	Applicant	Awaiting hearing
30/03/2023	GE220792	565 Murray Road, Vervale	Review of refusal to issue certificate (s97P(1))	Refusal	Applicant	Awaiting hearing
16/06/2023	T210567	28 Hill Street, Pakenham	Use and development of the land for a place of worship	Refusal	Applicant	Awaiting hearing
TBD	T220316	3 Cambridge Street, Lang Lang	Use and development of the land for a medical centre and the construction and display of one (1) business identification sign	Notice of Decision to Grant a Permit	Objector	Awaiting hearing
18/07/2023	T210643	44 Paternoster Road, Cockatoo	Use and Development of the Land for a Telecommunications facility	Notice of Decision to Grant a Permit	Objector	Awaiting hearing





11/05/2023 T210968 1-3 Savage Use and Refusal Applicant Awaiting (2 days) Street, Development of Land for a Child Care Centre

^{*}FTD denotes an application for review of Council's failure to issue a decision within the prescribed timeframe.



Matters Recently Decided at VCAT

App. No.	Address	Proposal	Council Decision	Appealed By	Outcome	Decision Date
T210333	14 A'Beckett Road, Bunyip	Subdivision of land into six (6) lots	FTD*	Applicant	Consent Order – Permit granted	1/2/2023
T210210	215A & 215 Princes Highway, Beaconsfield	Use and Development of the land for residential dwellings in stages, reduction of car parking and subdivision of land	FTD*	Applicant	Consent Order – Permit granted	21/12/2022

^{*}FTD denotes an application for review of Council's failure to issue a decision within the prescribed timeframe.

Resolution

Moved Cr Jack Kowarzik, seconded Cr Stephanie Davies.

That Council note the report.

Carried



5.3 Planning Matters Dealt with by Officers Under Delegated Authority

Responsible GM: Lili Rosic
Author: Jason Gilbert

Recommendation(s)

That Council note the report.

Executive Summary

The following matters have been dealt with under delegated powers since the last report to Council. The below is for the period 9 January 2023 to 9 February 2023.

Relevance to Council Plan

5.1 We practise responsible leadership

5.1.1 Build trust through meaningful community engagement and transparent decision-making.



Planning Matters Report

Beacon Hills Ward

Date Issued	Permit Number	Address	Proposal	Decision	Date Lodged
12/01/2023	T220434	35 Mount Burnett Road, Mount Burnett VIC 3781	Propose extension and alteration to an existing dwelling	Lapsed	23/06/2022
12/01/2023	T220783	14 McBride Road, Beaconsfield Upper VIC 3808	Externally paint a building within a Heritage Overlay	Issued	28/11/2022
17/01/2023	T200487	181 Mann Road, Pakenham Upper VIC 3810	Development of the land for a verandah, construction of an outbuilding and native vegetation removal	Issued	7/08/2020
17/01/2023	T210598	8 Madeline Court, Emerald VIC 3782	Development of Land for a Dwelling and Outbuilding and Native Vegetation Removal	Issued	9/08/2021
17/01/2023	T220489	27-33 Woods Street, Beaconsfield VIC 3807	Buildings and works associated with external alterations	Issued	22/07/2022
20/01/2023	T220196	440 Beaconsfield- Emerald Road, Guys Hill VIC 3807	Alteration and addition to an existing dwelling	Issued	19/11/2021
23/01/2023	T220086	29 St Georges Road, Beaconsfield Upper VIC 3808	Development of the land for one (1) outbuilding (garage)	Issued	12/02/2022
24/01/2023	T220753	35 Twin Creeks Road, Pakenham Upper VIC 3810	Buildings and works associated with an outbuilding	Issued	16/11/2022
6/02/2023	T180111 - 1	16 May Road, Beaconsfield VIC 3807	The amendment seeks to increase the number of proposed lots and dwellings to thirty-five (35)	Issued	22/12/2021
6/02/2023	T220529	288 Bourkes Creek Road, Pakenham Upper VIC 3810	Buildings and works associated with a dwelling	Issued	4/08/2022
7/02/2023	T220473	35 Burton Road, Beaconsfield Upper VIC 3808	Use and development of the land for a Dependent Person's Unit and removal of vegetation	NOD	7/07/2022
7/02/2023	T220540	23 Sugarloaf Road, Beaconsfield Upper VIC 3808	Buildings and works associated with a dwelling extension	Issued	9/08/2022
7/02/2023	T220567	40 Quamby Road, Guys Hill VIC 3807	Development of the land for one (1) outbuilding (carport)	Issued	23/08/2022
7/02/2023	T220805	170 Bourkes Creek Road, Pakenham Upper VIC 3810	Construction of a carport associated with the dwelling on the land	Issued	8/12/2022



Bunyip Ward

Date	Permit Number	Address	Proposal	Decision	Date Lodged
9/01/2023	T220759	1530 Princes Highway, Nar Nar Goon VIC 3812	Removal of easement	Issued	16/11/2022
10/01/2023	T220696	1610 Princes Highway, Nar Nar Goon VIC 3812	Removal of Easement	Issued	14/10/2022
23/01/2023	T210172 - 1	585 Bald Hill Road, Nar Nar Goon VIC 3812	Amendments to Planning Permit T210172 to allow for extensions to a VCE building and associated works associated with an existing Education Centre.	Issued	11/08/2022
23/01/2023	T220382	12 Henry Road, Bunyip VIC 3815	Development of the land for one (1) outbuilding (shed)	Issued	31/05/2022
25/01/2023	T220176 - 1	7 Fairway Court, Pakenham VIC 3810	Subdivision of Land into Two Lots generally in accordance with the approved Plans and Variation to Restrictive Covenant P289510Y by deleting Subsection A'	Issued	25/01/2023
25/01/2023	T220236	26A Pinehill Drive, Pakenham VIC 3810	Buildings and works associated with an outbuilding (shed)	Issued	5/04/2022
1/02/2023	T220390	17 Doran Road, Bunyip VIC 3815	Buildings and works associated with the construction of an outbuilding (shed)	Issued	3/06/2022
1/02/2023	T220542	130 Mont Albert Road, Garfield VIC 3814	Development of the land for one (1) outbuilding (shed)	Issued	10/08/2022
2/02/2023	T220544	119 Nar Nar Goon- Longwarry Road, Garfield VIC 3814	Buildings and Works (Construction of an Outbuilding and Extension to an existing dwelling (verandah))	Issued	10/08/2022
6/02/2023	T220568	Twr 1/330 Nar Nar Goon-Longwarry Road, Tynong VIC 3813	Buildings and Works (Construction of a Trainers Viewing Tower)	Issued	23/08/2022
6/02/2023	T220776	40 Snell Road, Nar Nar Goon North VIC 3812	Buildings and Works (Construction of a Replacement Dwelling)	Issued	24/11/2022
7/02/2023	T220589	164 Snell Road, Nar Nar Goon North VIC 3812	Buildings and Works (Construction of a Dwelling)	Issued	31/08/2022



Henty Ward

Date	Permit Number	Address	Proposal	Decision	Date Lodged
6/02/2023	T200723 - 1	37 Rogers Street, Pakenham VIC 3810	Amendment to planning permit T200723, issued for (Buildings and works associated with the construction of six (6) dwellings) to amend what the permit allows for and amendment the assessed plans	Issued	21/04/2022



Officer Ward

Date	Permit Number	Address	Proposal	Decision	Date Lodged
31/01/2023	T220586	27 Tivendale Road, Officer VIC 3809	Use and development of the land for a Child Care Centre	Issued	31/08/2022



Pakenham Hills Ward

Date	Permit Number	Address	Proposal	Decision	Date Lodged
17/01/2023	T200581 - 1	13 Palm Court, Pakenham VIC 3810	To amend the permit to allow the building of a retaining wall along the property boundaries	Issued	1/09/2022
2/02/2023	T210691	4 Tranquil Way, Pakenham VIC 3810	Development of land for a dwelling, earthworks and associated fencing	Issued	8/09/2021
7/02/2023	T220407	29 Breyleigh Drive, Pakenham VIC 3810	Buildings and Works (Construction of a Dwelling)	NOD	15/06/2022
7/02/2023	T220511	20 Solid Drive, Pakenham VIC 3810	Buildings and works associated with the construction of a dwelling, fence and associated earthworks	Issued	28/07/2022
7/02/2023	T220512	14 Tranquil Way, Pakenham VIC 3810	Buildings and works for one (1) dwelling	Issued	27/08/2022



Ranges Ward

Date	Permit	Address	Proposal	Decision	Date Lodged
	Number				
9/01/2023	T220547	4 Fell Road, Cockatoo VIC 3781	Development of the land for an outbuilding (garage)	Issued	11/08/2022
10/01/2023	T210932	7 Dorchester Road, Cockatoo VIC 3781	Buildings and works for an outbuilding with associated vegetation removal	Issued	13/12/2021
11/01/2023	T220573	9 Jeanne Street, Cockatoo VIC 3781	Buildings and works associated with a dwelling extension and habitable outbuilding	Issued	24/08/2022
11/01/2023	T220664	47 Mountain Road, Cockatoo VIC 3781	Buildings and works associated with one (1) outbuilding	Issued	3/10/2022
11/01/2023	T220738	4 Beatty Parade, Cockatoo VIC 3781	Earthworks exceeding 1 metre (associated with retaining wall) and development of the land for an outbuilding (garage)	Issued	3/11/2022
18/01/2023	T220698	80 Kilvington Drive, Emerald VIC 3782	Alterations and additions to an existing dwelling (second storey addition) and associated works	Lapsed	17/10/2022
25/01/2023	T220244	5 Bayview Road, Emerald VIC 3782	Buildings and Works (Extension to an Existing Dwelling and Construction of an Outbuilding)	Issued	7/04/2022
25/01/2023	T220488	4 Fell Road, Cockatoo VIC 3781	Development of the land for a Dependent Persons Unit and vegetation removal	Issued	19/07/2022
25/01/2023	T220762	2905 Gembrook- Launching Place Road, Gembrook VIC 3783	Buildings and Works (Construction of an External Staircase)	Issued	18/11/2022
1/02/2023	T220290	155 Mountain Road, Cockatoo VIC 3781	Use of the land for a Dependent Persons Unit	Issued	27/04/2022
3/02/2023	T220559	34 McBride Street, Cockatoo VIC 3781	Use of the land for the sale of packaged liquor	Issued	17/08/2022
6/02/2023	T220525	24 Avon Road, Avonsleigh VIC 3782	Buildings and works for an outbuilding (agricultural shed)	Issued	3/08/2022
7/02/2023	T230004	16 Neville Street, Cockatoo VIC 3781	Development of the land for an outbuilding (shed)	Issued	10/01/2023



Toomuc Ward

Date	Permit Number	Address	Proposal	Decision	Date Lodged
19/01/2023	T220750	58 Skyline Drive, Officer VIC 3809	Development of a new double storey dwelling including associated works	Issued	15/11/2022
31/01/2023	T220631	15 Rockies Ridge, Pakenham VIC 3810	Buildings and works (dwelling) within the Significant Landscape Overlay – Schedule 6	Issued	18/09/2022
1/02/2023	T180683 - 1	Lakeside Link, Pakenham VIC 3810	Section 72 Amendment to Planning Permit T180683 to allow for an Internally Illuminated Panel Sign and amendments to endorsed plans	NOD	8/03/2022
10/01/2023	T220646	28 Niseko Crescent, Pakenham VIC 3810	Buildings and works (dwelling) within the Significant Landscape Overlay – Schedule 6	Issued	27/09/2022



Westernport Ward

·					
Date	Permit Number	Address	Proposal	Decision	Date Lodged
12/01/2023	T220218	We 1/9 Sharnet Circuit, Pakenham VIC 3810	Use of the land as a Restricted Recreation Facility (gym)	Issued	22/03/2022
12/01/2023	T220704	10 Bellairs Place, Koo Wee Rup VIC 3981	Buildings and works associated with the construction of a verandah	Issued	19/10/2022
16/01/2023	T210165	219 Greenhills Road, Pakenham VIC 3810	Use and Development of Land for the Purpose of a Materials Recycling Facility	Issued	10/03/2021
17/01/2023	T220318	30 Southeast Boulevard, Pakenham VIC 3810	Subdivision of the land into six (6) lots	Issued	17/05/2022
17/01/2023	T220323	Southeast Boulevard (future 18 Link Road), Pakenham VIC 3810	Building and works for construction of seven (7) warehouses and ancillary offices and reduction in car parking	Issued	18/05/2022
17/01/2023	T220341	1710 Main Drain Road, VERVALE VIC 3814	Buildings and Works (Construction of a Farm Shed)	Issued	19/05/2022
25/01/2023	T220400	7 Sette Circuit, Pakenham VIC 3810	Building and Works (Construction of two (2) Warehouses and Ancillary Offices)	Issued	9/06/2022
30/01/2023	T220596	37 Bailey Boulevard, Koo Wee Rup VIC 3981	Buildings and works for an outbuilding	Issued	2/09/2022
30/01/2023	T220632	35 Tarmac Way, Pakenham VIC 3810	Subdivision of the land into two (2) lots	Issued	19/09/2022
2/02/2023	T220484	4 Complex Close, Pakenham VIC 3810	Use of land for a place of worship	Lapsed	15/07/2022
6/02/2023	T220545	10 O'Sullivan Street, Pakenham VIC 3810	Development of five storage units and associated works	Issued	11/08/2022
6/02/2023	T220787	4955 South Gippsland Highway, Lang Lang VIC 3984	Buildings and works to construct agricultural buildings (shed and barn)	Issued	30/11/2022
7/02/2023	T220786	10 Sette Circuit, Pakenham VIC 3810	Subdivision of the land into two (2) lots	Issued	29/11/2022
9/02/2023	T230016	225 Bridge Road, Modella VIC 3816	Buildings and works associated with an alteration and extension to an existing dwelling and construction of a carport	Issued	17/01/2023

Resolution

Moved Cr Jack Kowarzik, seconded Cr Collin Ross.

That Council note the report.

Carried



5.4 Planning Scheme Amendment Activity Report

File Reference: {file-reference}
Responsible GM: Lili Rosic
Author: Anita Ransom

Recommendation(s)

That Council note the report.

Executive Summary

The report provides an update on the status of active planning scheme amendments and planning scheme amendment requests received.

Status of Active Amendments

The following table provides details relating to planning scheme amendments that are currently being processed.



Resolution

Moved Cr Kaye Cameron, seconded Cr Carol Ryan.

That Council note the report.

Carried



6	Meeting Closure
Meet	ing closed at 7:24pm.

Minutes confirmed
Chairman