

6.2.2 Special Charge Scheme - Old Gembrook Catchment

Responsible GM: Peter Benazic Author: Donna Bird

Recommendation(s)

- 1. That Council notes that following the issue of the notice of decision by Council to declare a special charge scheme on 21 February 2022, to part fund the construction of Durban Road, Old Gembrook Road and Sherriff Road Emerald, 2 submissions were received by Council in the prescribed 28 day submission period following advertising this decision. Details of the submissions are outlined in attachment 5 to this report.
- 2. That a special charge in accordance with Section 163 of the Local Government, 1989 (the Act) be declared as follows:
 - a. A special charge is declared for a period until the works have been completed and the scheme finalised.
 - b. The special charge be declared for the purposes of defraying any expenses incurred by Council in relation to the construction of Durban Road, Old Gembrook Road and Sherriff Road Emerald including sealed road pavement, kerb & channel and associated drainage and incidental works. Council considers that these works will be of special benefit to those persons required to pay the special charge, (and who are described in succeeding parts of this resolution).
 - c. The special benefit accruing to those properties to be levied is considered to include improved access, improved amenity and appearance, improved roadside drainage, reduced mud and dust, reduced erosion and lessened nuisance.
 - d. The following be specified as the area for which the special charge is declared:
 - i. All those properties described in attachment 4 of this report and as highlighted on the plan included as attachment 2.
 - e. The following be specified as the land in relation to which the special charge is declared:
 - i. All properties described in attachment 4 of this declaration.
 - f. The following be specified as the criteria which form the basis of the special charge so declared:
 - i. Those properties fronting, abutting or adjacent to the works.
 - g. The following be specified as the manner in which the special charge so declared will be assessed and levied:
 - Existing lots, either developed or vacant, that gain, or will gain, primary (vehicular)
 access from a road being constructed would generally be required to contribute
 one benefit unit.
 - ii. Existing lots, either developed or vacant, with side or rear abuttal to a road being constructed would generally be required to contribute one half benefit unit.
 - iii. Existing lots, either developed or vacant, that gain, or will gain, primary access and also have side or rear abuttal to roads being constructed would generally be required to contribute one benefit unit.
 - iv. Existing lots that have the potential to be further subdivided or developed may be allocated a multiple development benefit unit charge.
 - v. The special charge will be levied by sending a notice to the person who is liable to pay, pursuant to Section 163 (4) of the Local Government Act, 1989.



- h. The total cost of the works is the amount shown in attachment 4 of this report estimated at \$2,390,000.00.
- i. The total amount of the special charge to be levied is the amount shown in attachment 4 of this report estimated at \$ 378,000.00.
- j. Having regard to the proceeding parts of this resolution but subject to Sections 166(1) and 167(6) of the Local Government Act, 1989, it is recorded that:
 - i. The owners of the land described in columns A and B of the table in attachment 4 are estimated liable for the respective amounts set out in column F of the table in attachment 4 and:
 - ii. Such owners may, subject to any further resolution of Council pay the special charge in the following manner:
 - The charge will become due and payable within one month of the issue of the notice requesting payment pursuant to Section 167(3) of the Local Government Act, 1989.
 - The charge may be paid by:
 - Lump sum within one month of the issue of the notice without incurring interest, or
 - Quarterly instalments of principal and interest over a period of up to seven years.
 - Interest will not be charged for three months after the issue of the notice provided the person liable makes timely payment in accordance with the payment arrangements that may be agreed on by Council.
 - In accordance with Sections 167(6)(b) and 172 of the Act, the rate of interest which is payable on instalments is set at the 180 day bank bill rate as published in the Australian Financial Review plus one percent and reviewed every three months, (provided that it will not exceed the rate fixed by the Governor in Council by order of the purposes of Section 172(2A) in which case the rate of interest shall be the maximum rate fixed by the Governor in Council by order for the purposes of this section).
- k. There are no incentives for prompt payment, rebates or concessions associated with this special charge.

Attachments

- 1. SCS Process Checklist Old Gembrook Catchment [6.2.2.1 1 page]
- 2. Old Gembrook Catchment map [6.2.2.2 2 pages]
- 3. PROCIVIL P C 21017- CC P-01 Old Gembrook Catchment, Emerald [6.2.2.3 13 pages]
- 4. Major Roads Program Special Charge Scheme SCS Apportionment Sheet Old Gembroo [6.2.2.4 5 pages]
- 5. Submissions Hearing Old Gembrook Catchment [6.2.2.5 2 pages]

Executive Summary

This report proposes to have a special charge declared to part fund the construction of Durban Road, Old Gembrook Road and Sherriff Road Emerald. It follows Council's resolution of 21 February 2022 to communicate its intention to declare a special charge for this purpose.

The Durban Road, Old Gembrook Road and Sherriff Road Emerald catchment is included in the Australian Government funded Sealing the Hills program. A recent survey of the property owners in the indicated roads in this catchment indicated 62% property owner support to contributing to a scheme from the responses received. Included property owners will receive special benefit as a result of the works including improved resident amenity, reduction in dust



and associated health issues, improved drainage, less wear and tear on vehicles, reduced road maintenance costs and overall improved liveability.

The preliminary estimated cost of the proposed works is \$2,390,000.00 of which \$378,000.00 is proposed to be funded via the proposed special charge contribution received from the included property owners. This will leave an approximate balance of \$2,012,000.00 to be funded from the Australian Government grant.

Property owner contributions have been assessed based on the benefit gained by each existing developed or vacant allotment, capped by Council at \$7,000 per benefit unit, (refer to benefit unit definition below). Councils special rates and charges policy provides for levies to be paid in quarterly instalments that include principle and interest. For the Sealing the Hills program it has been decided that a maximum 7-year payment period be adopted. The financial hardship provisions of this policy provide further relief to those owners demonstrating genuine financial hardship.

Following Council's resolution on 21 February 2022 included property owners were notified of the intention to declare a special charge by mail and by advertisement in the Pakenham Gazette and Hills Trader. 2 submissions were received in the prescribed 28 day submission period. Details of these submissions are outlined in attachment 5 of this report.

Background

The Old Gembrook catchment that includes Durban Road, Old Gembrook Road and Sherriff Road is included for construction in Council's Sealing the Hills program. The properties included are shown on the plan included as attachment 2 to this report.

A survey of the property owners within the scheme boundary, (total of 55), was undertaken asking if they were in support of contributing to a special charge scheme at a capped contribution rate of \$7,000 per benefit unit, with a benefit unit being defined as:

- Existing lots, either developed or vacant, that gain, or will gain, primary (vehicular) access from a road being constructed would generally be required to contribute one benefit unit (\$7,000) towards the cost of construction.
- Existing lots, either developed or vacant, with side or rear abuttal to a road being constructed would generally be required to contribute one half benefit unit (\$3,500) towards the cost of construction.
- Existing lots, either developed or vacant, that gain, or will gain, primary access and have side or rear abuttal to roads being constructed would generally be required to contribute one benefit unit (\$7,000) in total
- Existing lots that have the potential to be further subdivided or developed may be allocated a multiple development benefit unit charge.

Table 1. Questionnaire responses

	Number	Percentage
Total no. properties in scheme	55	100%
No. of responses received	39	70.9%
No. of responses supporting the scheme	34	87.2%
No. of responses opposing the scheme	5	12.8%



Following consideration of the survey responses a special charge scheme has been prepared to part fund the construction of Durban Road, Old Gembrook Road and Sherriff Road Emerald.

Following Council's resolution on 21 February 2022 affected property owners were notified of the intention to declare a special charge scheme.

Council received 2 written and heard submissions. Details of these submissions are outlined in attachment 5.

Policy Implications

The proposed special charge scheme has been developed in accordance with the provisions of the Local Government Act, Cardinia Councils Special Rate and Charge Policy and the adopted Sealing the Hills program. It is based on community benefit, health, safety, amenity and property owner support.

Section 163 of the Local Government Act provides that Council may not recover a greater portion of the cost of the works than calculated in accordance with the statutory 'benefit ratio' as set out in the previous notice of decision report presented to Council on 21 February 2022. Given that Council has capped the property owner contribution at \$7,000 per benefit unit, the proposed scheme is compliant.

Relevance to Council Plan

2.1 We support the creation of liveable spaces and places

2.1.5 Upgrade Council's road network to improve safety and connectivity while considering traffic demand and freight transport needs.

Climate Emergency Consideration

The Sealing the Hills project will consider climate emergency reduction measures such as:

- minimising tree removal through innovative road design
- use of LED lighting to reduce energy emissions
- utilising local contractors and local road & drainage construction materials to minimise travel
- investigating the reuse and use of recycled road construction materials

Consultation/Communication

A letter was sent in November 2021 to the property owners of Durban Road, Old Gembrook Road, Sherriff Road Emerald outlining specifics in relation to their inclusion in the Sealing the Hills program and the associated special charge scheme proposal.

As a consequent of Covid 19 restrictions, no face to face community consultation could be undertaken. However, property owners were provided with the opportunity to speak directly to the project engineering and special charge scheme staff and to view the preliminary construction plans and special charge scheme information online.

In December 2021 a questionnaire was mailed to property owners asking them to indicate their support/opposition to contributing to a special charge scheme at the capped rate of \$7,000 per benefit unit. As outlined above 39 questionnaire responses from 55 properties were received.



Following the Council resolution on 21 February 2022 where notice of decision was resolved to issue a notice of intention to declare a special charge, property owners were sent a letter and advertisements outlining the proposal placed in the Pakenham Gazette and Hills Trader, providing owners with the opportunity to make a submission or objection within the prescribed 28-day period.

Financial and Resource Implications

The scheme funding arrangements are as outlined in Table 2.

Table 2. Preliminary estimated cost of project

Total estimated cost of scheme	\$2,390,000.00
Total Council contribution (approx. 84.18%)	\$2,012,000.00
Benefiting property owner contribution (approx. 15.82%)	\$378,000.00

Note: the estimated project cost includes an allowance of 15% for design, supervision, and administration of the scheme.

The Australian Government \$150m grant will be used to fund Council's contribution.

Property owners will be offered the option of paying their contribution in full, or by quarterly instalments over 7-years. Instalment payments will include principle and interest, with interest calculated at the declaration of the scheme based on Council's borrowing rate at the time plus one percent.

Council will require the first payment, either in full or by instalment to be made within 6-months of the practical completion of the works.

Conclusion

That Council proceed to declare a special charge over the properties listed in attachment 4 to part fund the construction of Durban Road, Old Gembrook Road and Sherriff Road Emerald including a sealed road pavement, kerb and channel and associated drainage and ancillary works, generally in accordance with the concept plans included in attachments 3.

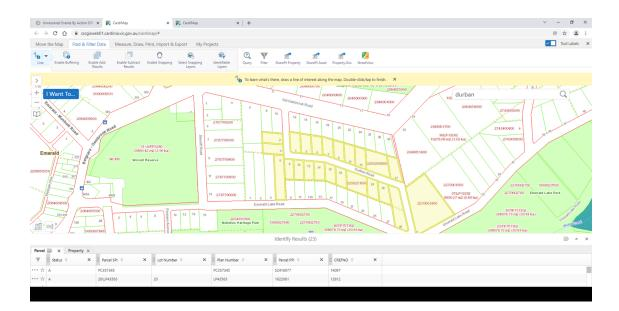
Sealing the Hills program Special Charge Scheme process checklist

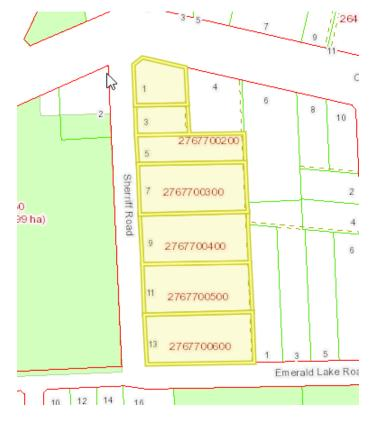


Special charge scheme projects (Section 163 Local Government Act)

Complete	Stage	Description
✓	Survey of landowners	Initial survey of property owners to assist in determining the need, associated issues and level of support for the proposed works and special rate/charge scheme.
✓	Approval to prepare scheme	Decision made to prepare scheme or to shelve project following consideration of the survey of property owners and feedback from the community. If the decision is that the scheme should proceed, the engineering design is completed, and a detailed estimate and an apportionment of costs are prepared. If a decision is made that the scheme should not proceed based on resident and community feedback, the affected residents are advised accordingly
✓	Intention to declare scheme	Report to Council providing information on proposed scheme including advice of impending advertising of scheme and declaration of charge. Report seeks Council approval by resolution to proceed with process.
✓	Advertisement and notification	The proposed scheme is advertised in the local newspaper and all affected property owners are notified by mail of proposed works, costs and contributions. This advertisement and notification indicate Council's intention to <i>declare</i> a scheme in a month's time and seeks submissions from affected property owners. Details of the scheme may be inspected at the shire offices.
✓	Submissions	From the time of advertising, property owners have 28 days (as set down by the Act) to lodge submissions, either in support or opposing the proposed scheme.
✓	Submissions review panel hearing	A Submissions Review Panel is convened (may be Council Committee or whole Council) and meets to consider submissions. Some submissions are written only. Submitters may also request to be heard before the committee. The panel makes a recommendation to Council regarding the scheme.
	Abandonment of scheme	The panel may recommend to Council that the scheme be abandoned. After considering the panel's report, Council may proceed to abandon the scheme following which property owners are notified and the scheme does not proceed.
✓	Declaration report	Alternatively, the panel may recommend to Council that the scheme proceed. After considering the panel's report, Council may proceed to <i>declare</i> the charges in accordance with its advertised intent. • After this the Finance Manager issues the levy notices and there is a formal charge placed on the property. • This is the final step in the process for Council to make a decision on the scheme
×	Appeal	Property owners may lodge an application for review of Council's decision with the Victorian Civil and Administrative Tribunal (VCAT) within one month of issue of the levy notice. An appeal is listed, heard and determined by the tribunal and this process generally takes four to six months. Decisions made by VCAT are binding on all parties.
*	Construction	Council may then proceed to construction. Tenders are invited and a contractor appointed to construct the works. Invoices are issued seeking payment of the declared contribution. Payment may be by instalments or lump sum. The social responsibility provisions of Council's Special Charge Policy provide for those facing financial difficulty.
×	Final cost report	At the completion of the works the scheme is <i>finalised</i> and a report presented to Council.

Durban Rd, Old Gembrook Rd, Sherriff Rd



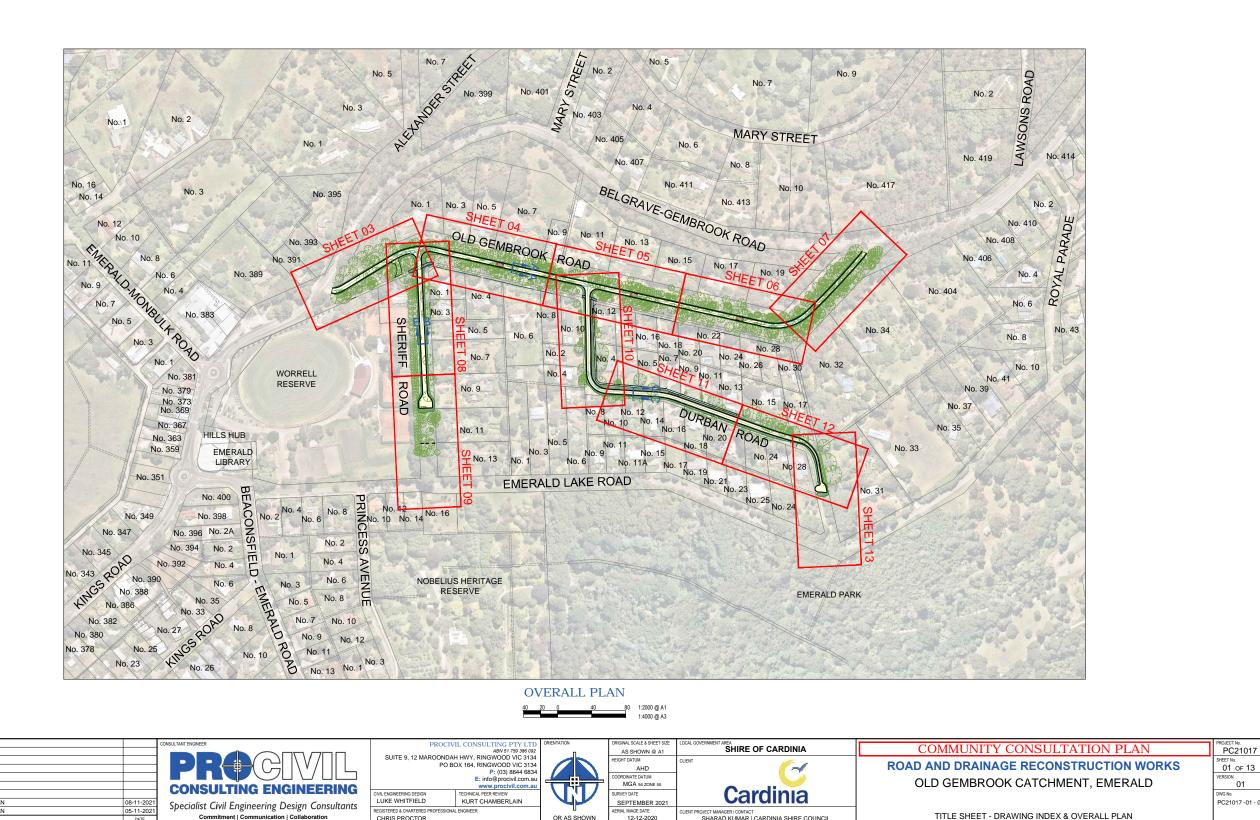




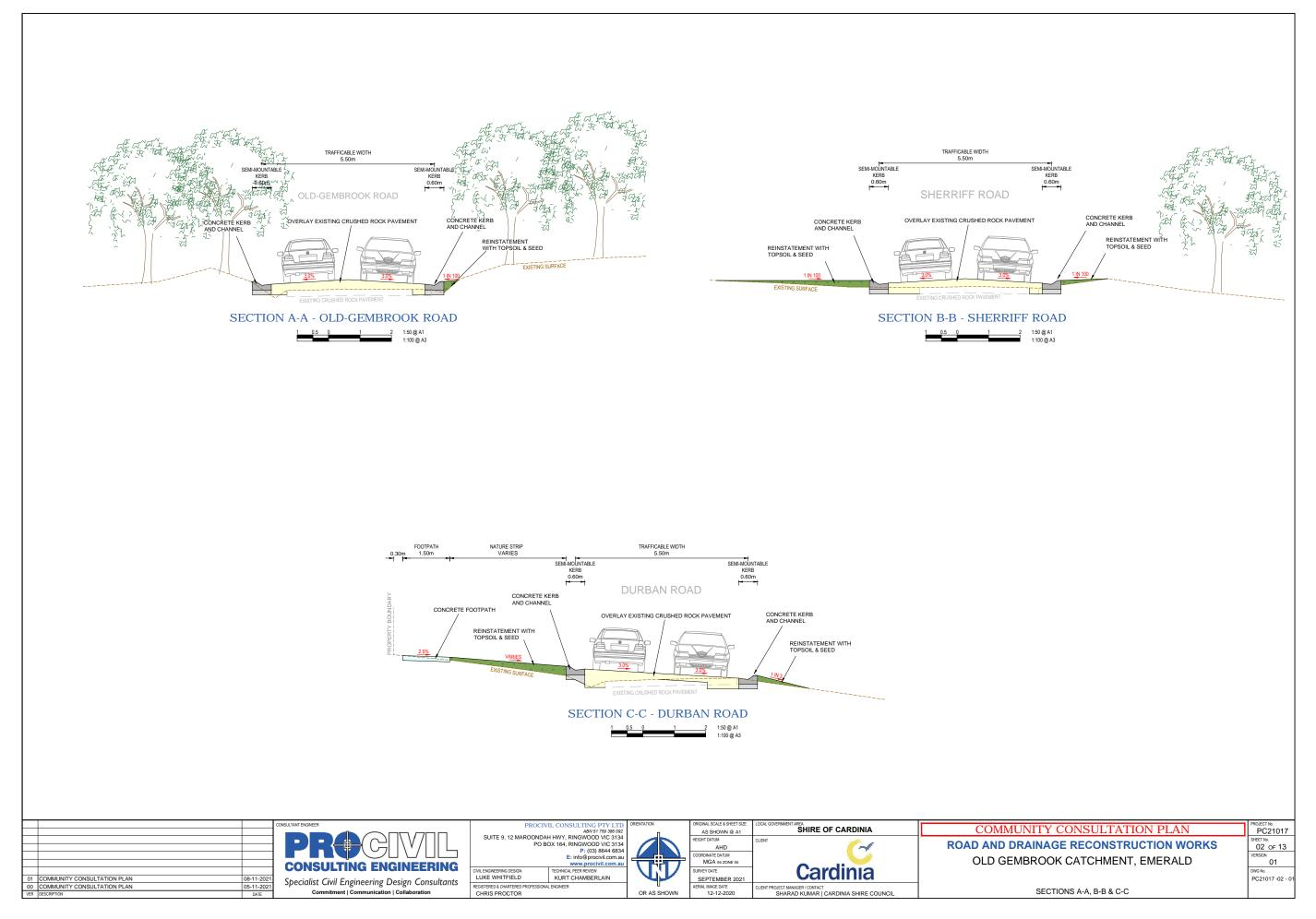
ROAD AND DRAINAGE RECONSTRUCTION WORKS

DRAWING INDEX

OLD GEMBROOK CATCHMENT, EMERALD



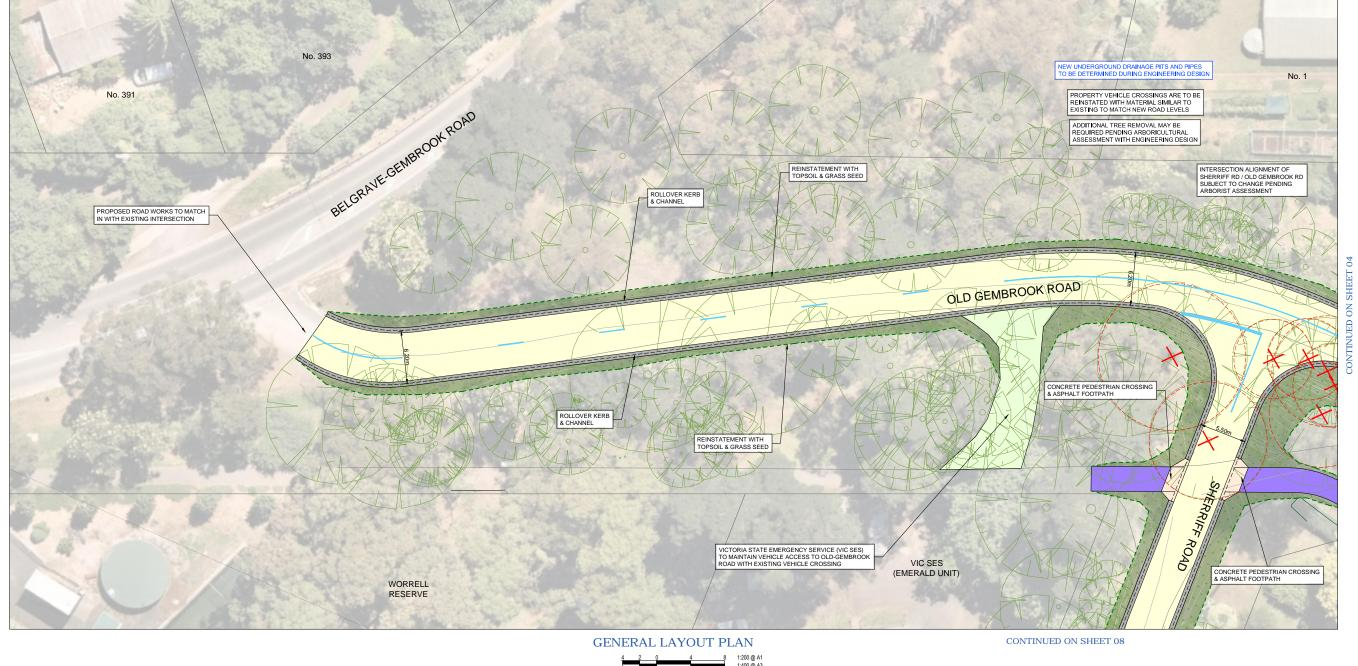
ORDINARY COUNCIL MEETING 16 MAY 2022 ATTACHMENT 6.2.2.3





WARNING
BEWARE OF UNDERGROUND SERVICES
THE LOCATION OF SUSTING UNDERGROUND SERVICES ARE APPROXIMATE ONLY AND THEIR EXACT POSITION SHOULD BE PROVEN ON SITE. NO GUARANTE IS GIVEN THAT ALL EXISTING SERVICES ARE SHOWN.





CONSULTANT ENGINEER

PRODUCTION CONSULTING ENGINEERING

OB-11-2021
Ob-11-2021
Ob-11-2021
Ob-11-2021
Ob-11-2021

PROCIVIL CONSULTING PTY LTD

ABM 91 799 386 992

SUITE 9, 12 MAROONDAH HWY, RINGWOOD VIC 3134
PO BOX 164, RINGWOOD VIC 3134
E: info@procivil.com.au

WWW.procivil.com.au

VIL ENGINEERING DESIGN
LUKE WHITFIELD
KURTER ADMINISTREP PROFESSIONAL PROMETER

KURT CHAMBERLAIN

GISTIERDA FABRER PROFESSIONAL PROMETER

KURT CHAMBERLAIN





COMMUNITY CONSULTATION PLAN

ROAD AND DRAINAGE RECONSTRUCTION WORKS

OLD GEMBROOK CATCHMENT, EMERALD

GENERAL LAYOUT PLAN

01 DWG No. PC21017 -03 - 01

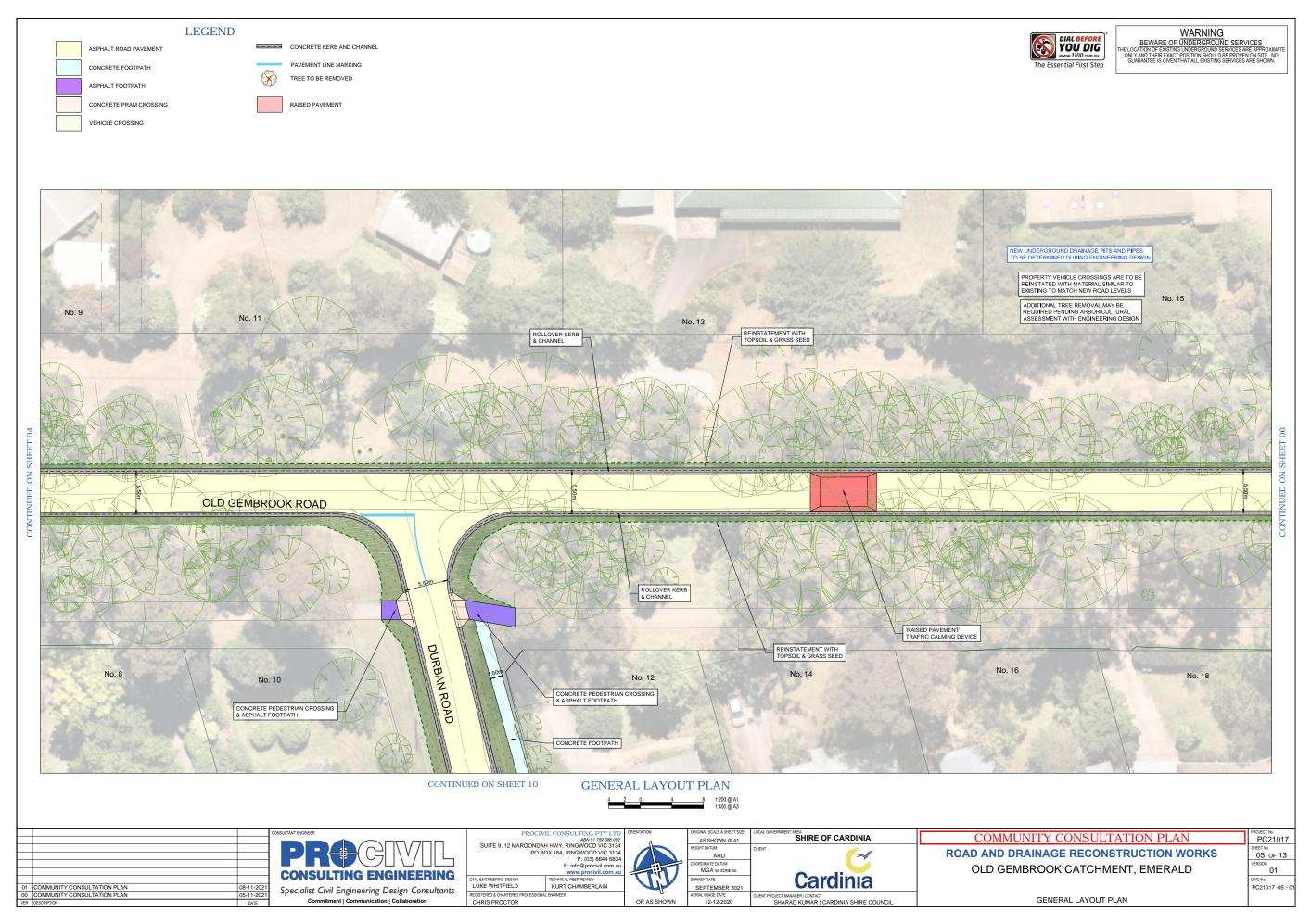
PC21017

03 of 13

Ordinary Council Meeting 16 May 2022

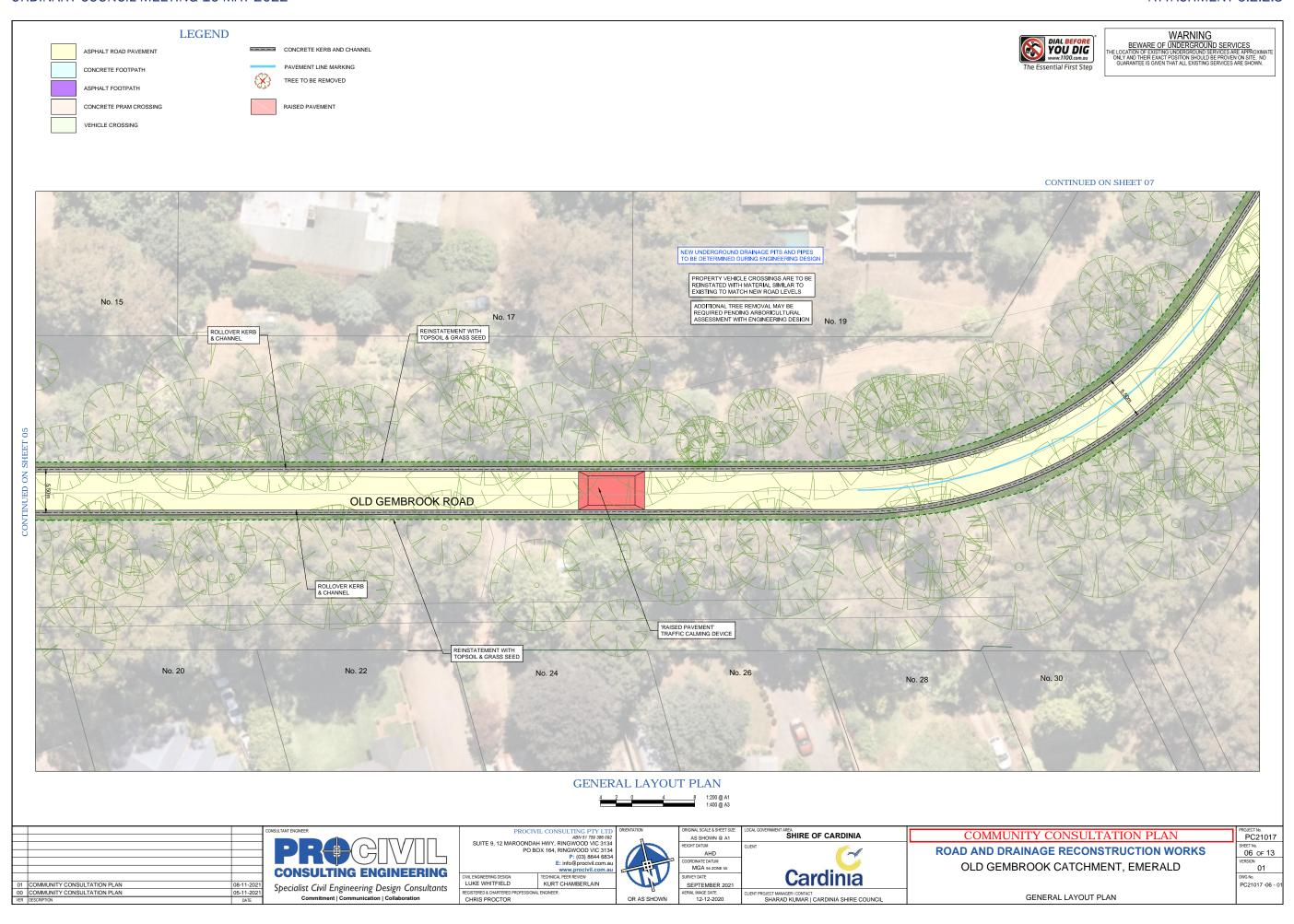
01 COMMUNITY CONSULTATION PLAN 00 COMMUNITY CONSULTATION PLAN




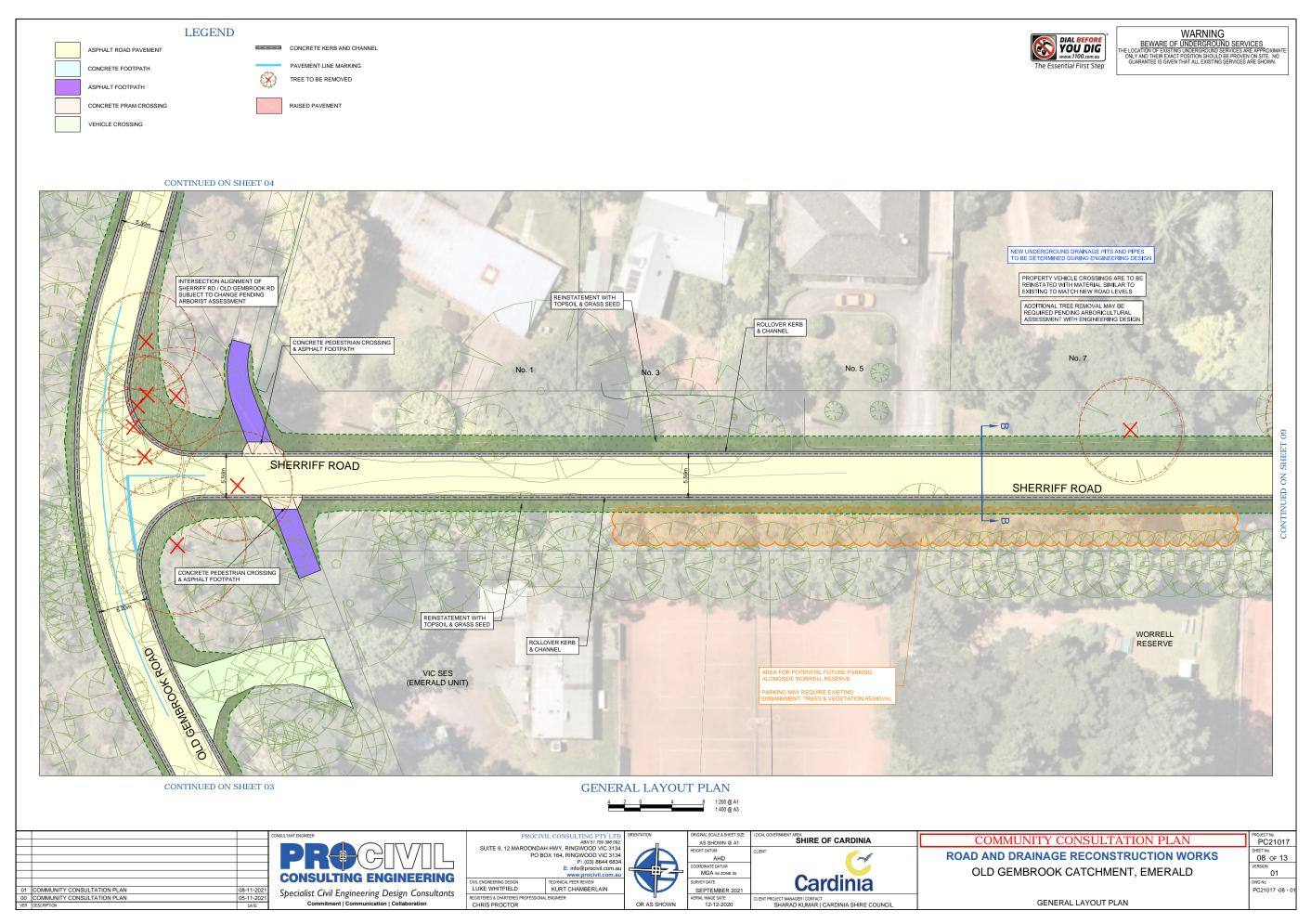


328

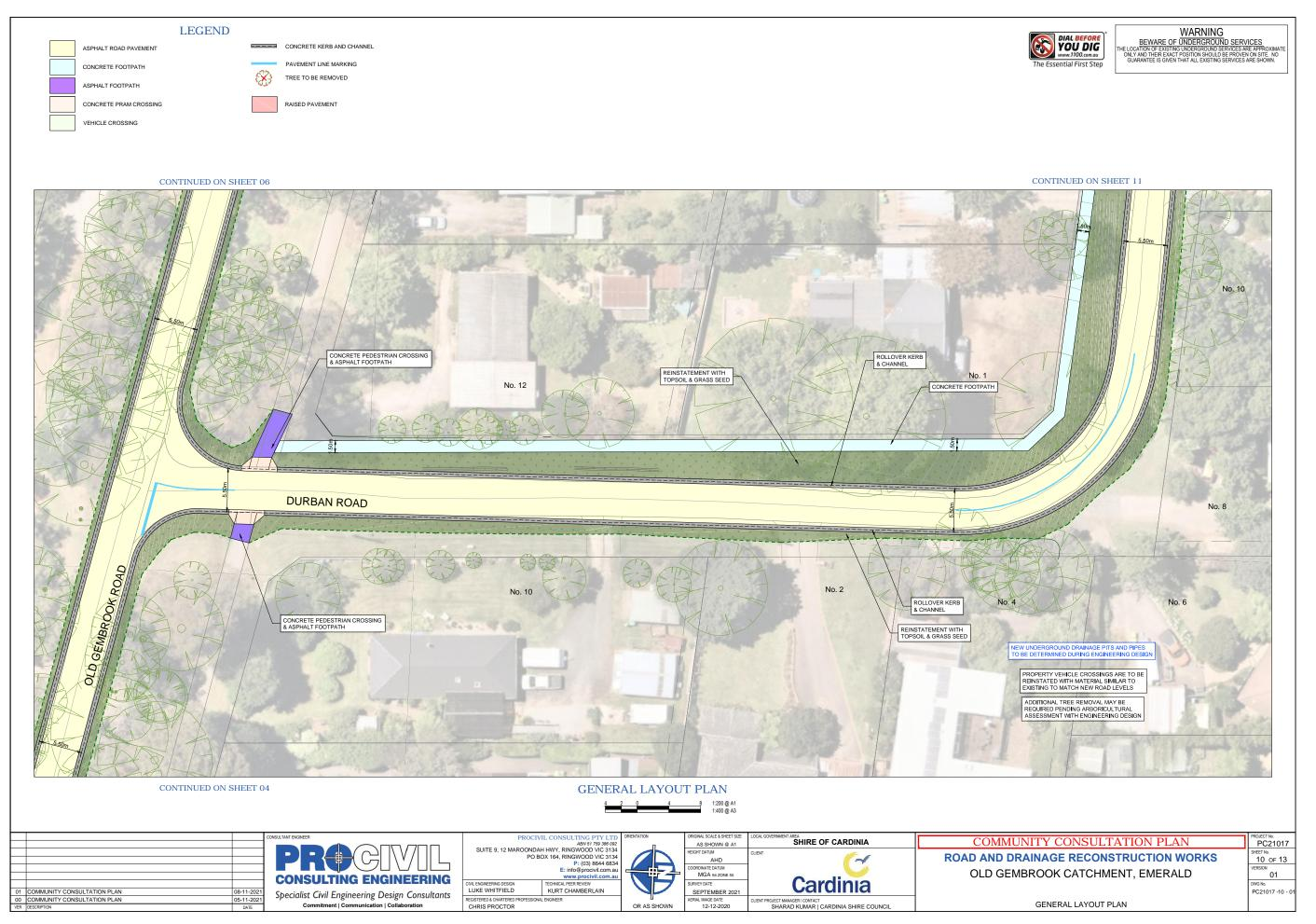
329

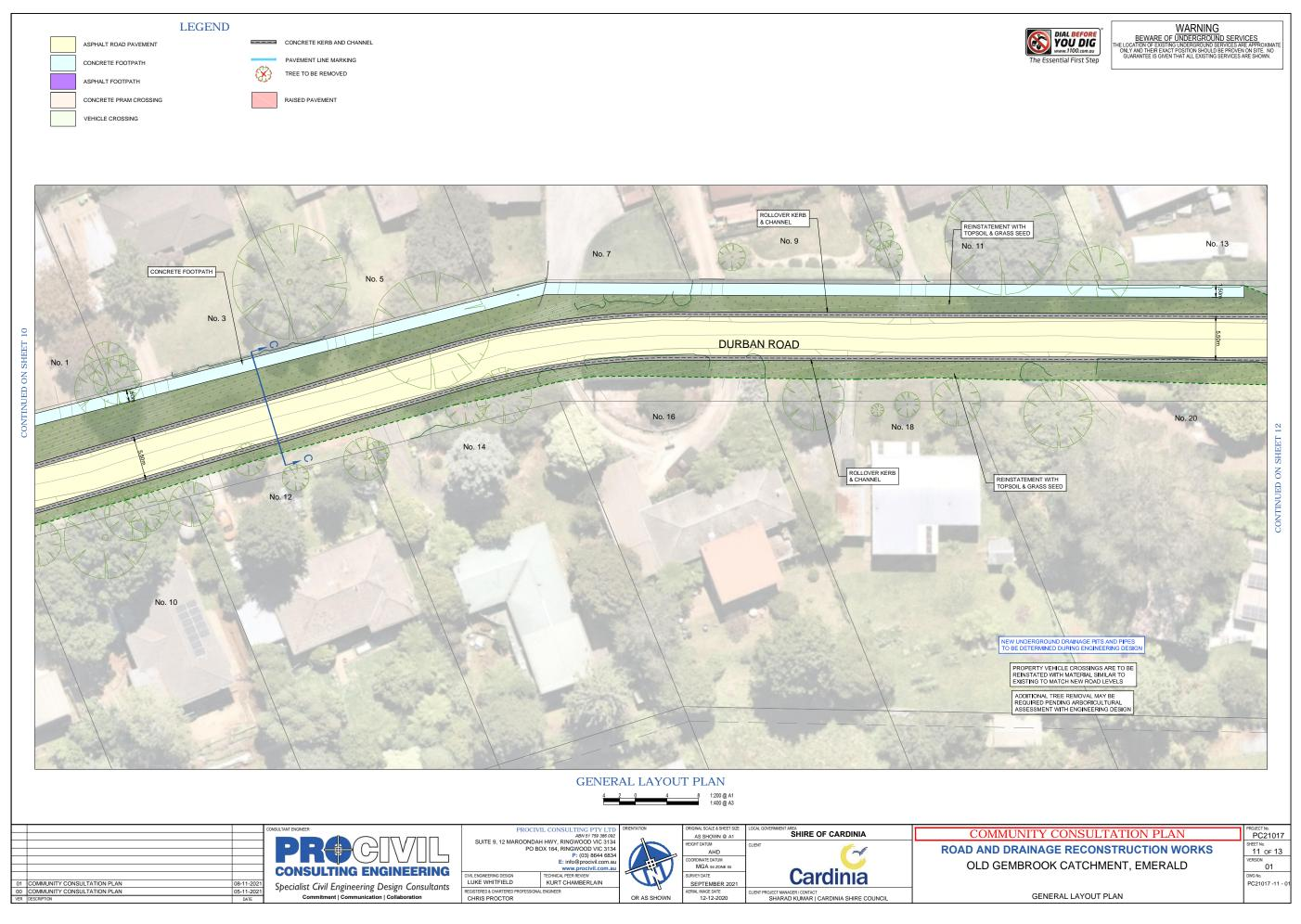















ROLLOVER KERB & CHANNEL

ROLLOVER KERB & CHANNEL

ASPHALT ROAD PAVEMENT

CONCRETE FOOTPATH

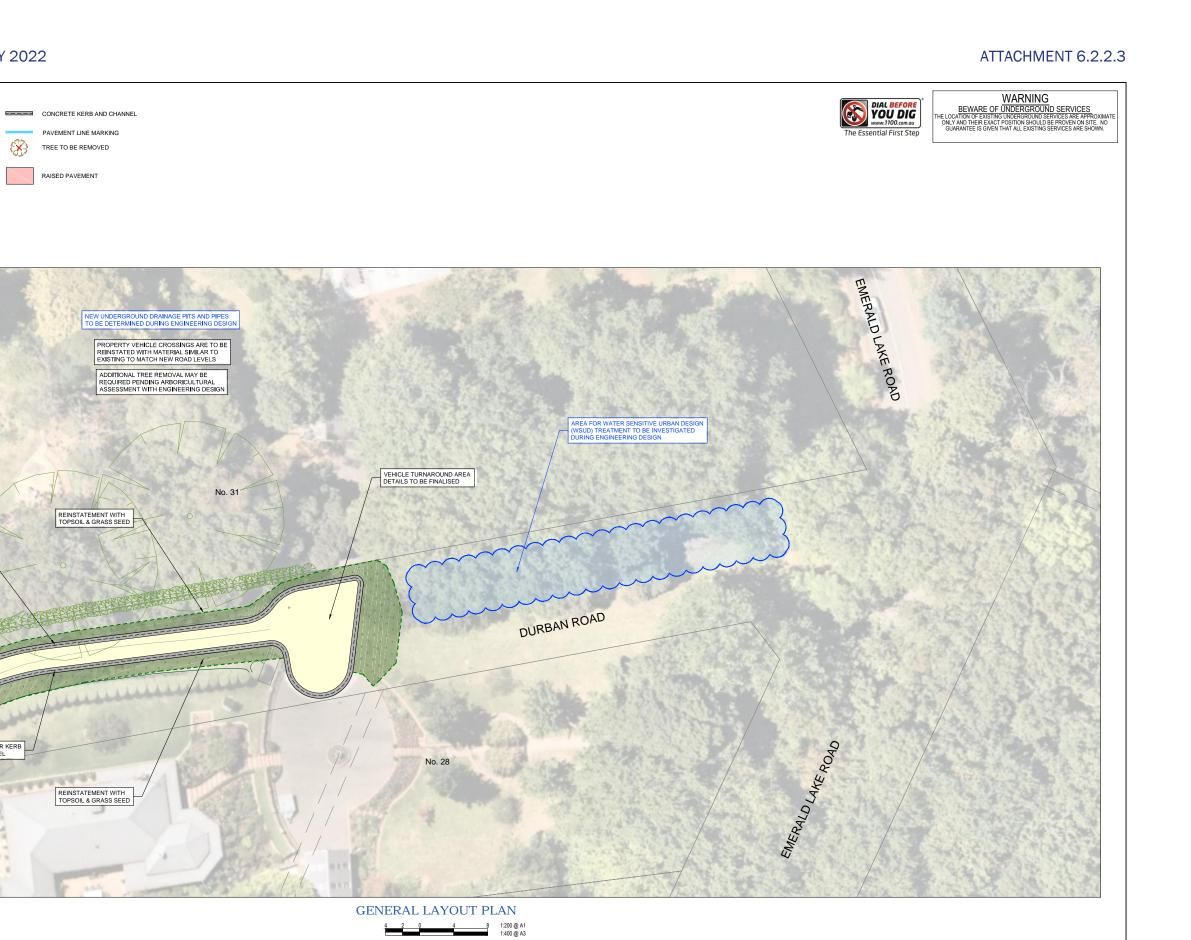
ASPHALT FOOTPATH CONCRETE PRAM CROSSING

VEHICLE CROSSING

LEGEND

TREE TO BE REMOVED

RAISED PAVEMENT











COMMUNITY CONSULTATION PLAN **ROAD AND DRAINAGE RECONSTRUCTION WORKS** OLD GEMBROOK CATCHMENT, EMERALD

GENERAL LAYOUT PLAN

DWG No. PC21017 -13 - 0

Ordinary Council Meeting 16 May 2022

01 COMMUNITY CONSULTATION PLAN 00 COMMUNITY CONSULTATION PLAN

PC21017

13 of 13

01

Major Roads Program - Special Charge Scheme (SCS) Apportionment Sheet - Old Gembrook, Emerald Catchment

Road - Old Gembrook Road, Durban Road and Sherriff Road, Emerald

PROJECT COST SUMMARY				
Total Project Cost (Inc. Design, Supervision/Admin & Offset)	\$2,390,000.00			
Total Council Contribution	\$2,012,000.00			
Total Landowner Contribution	\$378,000.00			
Financing Costs	\$33,075.00			

COUNCIL COS	Γ SUMMARY
Council 30%	\$717,000.00
Contribution	\$717,000.00
Subsidy for costs above	¢4 305 000 00
FedFund ceiling	\$1,295,000.00
Total Council Cost	\$2,012,000.00

APPORTIONMENT SUMMARY						
Unit Ratio =	100					
Total Landowner Units =	54					
Total Council Units =	Nil					
\$ / Unit =	\$30,981.48					
FedFund Ceiling \$/ Unit =	\$7,000.00					

DESCRIPTION	PROPERTY ADDRESS	ASSESSMENT NO.	DEVELOPMENT / BENEFIT UNIT	CHARGE FOR THE WORKS	ADJUSTED FOR CEILING	FINANCING CHARGE	TOTAL CHARGE	YEARLY CHARGE
L44 LP43153	1 Durban Rd	2250200100	1	\$ 30,981.48	\$ 7,000.00	\$ 612.50	\$ 7,612.50	\$ 1,087.50
L40 LP43153 2	2 Durban Rd	2250250100	1	\$ 30,981.48	\$ 7,000.00	\$ 612.50	\$ 7,612.50	\$ 1,087.50
CP100357	3 Durban Rd	2250200200	1	\$ 30,981.48	\$ 7,000.00	\$ 612.50	\$ 7,612.50	\$ 1,087.50
L19 LP43563	4 Durban Rd	2250250200	1	\$ 30,981.48	\$ 7,000.00	\$ 612.50	\$ 7,612.50	\$ 1,087.50
L25 LP43563 V8343 F738	5 Durban Rd	2250200300	1	\$ 30,981.48	\$ 7,000.00	\$ 612.50	\$ 7,612.50	\$ 1,087.50
L1 TP194164	6 Durban Rd	2250250300	1	\$ 30,981.48	\$ 7,000.00	\$ 612.50	\$ 7,612.50	\$ 1,087.50
L3 LP43563 7	7 Durban Rd	2250200400	1	\$ 30,981.48	\$ 7,000.00	\$ 612.50	\$ 7,612.50	\$ 1,087.50
L17 LP43563 8	8 Durban Rd	2250250400	1	\$ 30,981,48	\$ 7,000,00	\$ 612.50	\$ 7,612.50	\$ 1.087.50
	9 Durban Rd	2250200500	1		\$ 7,000.00	\$ 612.50		\$ 1.087.50
	10 Durban Rd	2250250500	1		\$ 7,000.00	\$ 612.50	, ,, ,,	\$ 1,087.50
	11 Durban Rd	2250200600	1		\$ 7,000.00	\$ 612.50	\$ 7,612.50	
	12 Durban Rd	2250250600	1		\$ 7,000.00	\$ 612.50		\$ 1,087.50
	13 Durban Rd	2250200700	1		\$ 7,000.00	\$ 612.50	· · · · · · · · · · · · · · · · · · ·	\$ 1,087,50
	14 Durban Rd	2250250700	1		\$ 7,000.00	\$ 612.50		\$ 1,087.50
	15 Durban Rd	2250200800	1		\$ 7,000.00	\$ 612.50		\$ 1,087.50
	16 Durban Rd	2250250800	1		\$ 7,000.00	\$ 612.50		\$ 1,087.50
	17 Durban Rd	2250200000	1		\$ 7,000.00	\$ 612.50		\$ 1,087.50
	18 Durban Rd	2250250900	1		\$ 7,000.00	\$ 612.50	\$ 7,612.50	
	20 Durban Rd	2250251000	1		\$ 7,000.00	\$ 612.50	\$ 7,612.50	\$ 1,087.50
	24 Durban Rd	2250251000	1	· · · · · · · · · · · · · · · · · · ·	\$ 7,000.00	\$ 612.50		\$ 1,087.50
			1			\$ 612.50		
	26 Durban Rd	5000030487	1		7 .,	7		7 1,007.50
	28 Durban Rd	2250251300			\$ 7,000.00			\$ 1,087.50
	1 Sherriff Rd	2648050100	1		\$ 7,000.00	\$ 612.50	, ,, ,,	\$ 1,087.50
	3 Sherriff Rd	2767700100	1		\$ 7,000.00		, ,, ,,	\$ 1,087.50
	5 Sherriff Rd	2767700200	1		\$ 7,000.00	\$ 612.50	\$ 7,612.50	
	7 Sherriff Rd	2767700300	1	\$ 30,981.48	\$ 7,000.00	\$ 612.50	\$ 7,612.50	\$ 1,087.50
	9 Sherriff Rd	2767700400	1	· · · · · · · · · · · · · · · · · · ·	\$ 7,000.00		\$ 7,612.50	
	11 Sherriff Rd	2767700500	0.5	,	\$ 3,500.00	\$ 306.25	7 0,000.00	\$ 543.75
	1 Old Gembrook Rd	2648000100	1	· · · · · · · · · · · · · · · · · · ·	\$ 7,000.00	\$ 612.50		\$ 1,087.50
	3 Old Gembrook Rd	2648000200	1	,,	\$ 7,000.00	\$ 612.50	T .,	\$ 1,087.50
	4 Old Gembrook Rd	2648050200	1		\$ 7,000.00	\$ 612.50	7 .,022.00	\$ 1,087.50
	5 Old Gembrook Rd	2648000300	1		\$ 7,000.00	\$ 612.50	\$ 7,612.50	
L1 PS441581	6 Old Gembrook Rd	2648050300	1	\$ 30,981.48	\$ 7,000.00	\$ 612.50	\$ 7,612.50	\$ 1,087.50
L4 LP119304	7 Old Gembrook Rd	2648000400	1	\$ 30,981.48	\$ 7,000.00	\$ 612.50	\$ 7,612.50	\$ 1,087.50
L2 LP43563 8	8 Old Gembrook Rd	2648050400	1	\$ 30,981.48	\$ 7,000.00	\$ 612.50	\$ 7,612.50	\$ 1,087.50
L2 LP77813 V8684 F005	9 Old Gembrook Rd	2648000500	1	\$ 30,981.48	\$ 7,000.00	\$ 612.50	\$ 7,612.50	\$ 1,087.50
CP152951 1	10 Old Gembrook Rd	2648050500	1	\$ 30,981.48	\$ 7,000.00	\$ 612.50	\$ 7,612.50	\$ 1,087.50
L5 LP119304	11 Old Gembrook Rd	2648000600	1	\$ 30,981.48	\$ 7,000.00	\$ 612.50	\$ 7,612.50	\$ 1,087.50
L15 LP43563	12 Old Gembrook Rd	2648050600	1	\$ 30,981.48	\$ 7,000.00	\$ 612.50	\$ 7,612.50	\$ 1,087.50
L6 LP119304 V9186 F538	13 Old Gembrook Rd	2648000700	1	\$ 30,981.48	\$ 7,000.00	\$ 612.50	\$ 7,612.50	\$ 1,087.50
1	14 Old Gembrook Rd	2648050700	1		\$ 7,000.00	\$ 612.50		\$ 1,087.50
	15 Old Gembrook Rd	2648000800	1	\$ 30,981,48	\$ 7,000,00	\$ 612.50		\$ 1,087.50
	16 Old Gembrook Rd	2648050800	1		\$ 7,000.00	\$ 612.50	, ,, ,,	\$ 1,087.50
	17 Old Gembrook Rd	2648000900	1		\$ 7,000.00	\$ 612.50	\$ 7,612.50	
	18 Old Gembrook Rd	2648050900	1		\$ 7,000.00	\$ 612.50		\$ 1,087.50
	19 Old Gembrook Rd	2648001000	1		\$ 7,000.00	\$ 612.50		\$ 1,087.50
	20 Old Gembrook Rd	2648051000	1	\$ 30,981.48	\$ 7,000.00	\$ 612.50	\$ 7,612.50	\$ 1,087.50
	22 Old Gembrook Rd	2648051100	1		\$ 7,000.00	\$ 612.50	, ,, ,,	\$ 1,087.50
	24 Old Gembrook Rd	2648051100	1		\$ 7,000.00	\$ 612.50		\$ 1,087.50
					+ .,			
	26 Old Gembrook Rd	2648051300	1		\$ 7,000.00	7	, ,, ,,	\$ 1,087.50
	28 Old Gembrook Rd	2648051400			\$ 7,000.00	\$ 612.50	\$ 7,612.50	
L45 LP43153 V8357 F706; L1 TP5703 V10		2648051500	1		\$ 7,000.00	\$ 612.50	T .,	\$ 1,087.50
	32 Old Gembrook Rd	2648051600	1	,	\$ 7,000.00	\$ 612.50	, ,, ,,	\$ 1,087.50
	34 Old Gembrook Rd	2648051700	1	9 50,501.10	\$ 7,000.00	\$ 612.50	y //012.50	\$ 1,087.50
L36 LP13262	31 Emerald Lake Rd	2270001400	0.5	\$ 15,490.74	\$ 3,500.00	\$ 306.25	\$ 3,806.25	\$ 543.75

Total		54 \$	1,673,000.00	\$ 378,000.00	\$ 33,075.00	\$ 411,075.00	\$ 58,725.00
	<u>'</u>						

Total project cost includes 15% design/supervision/admin allowance Financing charge estimated on 5% interest paid in quarterly installments over a 7 year repayment period

Resident Response to the SCS

Property Address	For	Against	No response
1 Durban Rd	1		
2 Durban Rd	1		
3 Durban Rd			1
4 Durban Rd	1		
5 Durban Rd	1		
6 Durban Rd	1		
7 Durban Rd	1		
8 Durban Rd			1
9 Durban Rd	1		
10 Durban Rd	1		
11 Durban Rd	1		
12 Durban Rd			1
13 Durban Rd	1		
14 Durban Rd	1		
15 Durban Rd			1
16 Durban Rd			1
17 Durban Rd		1	
18 Durban Rd	1		
20 Durban Rd	1		
24 Durban Rd			1
26 Durban Rd	1		
28 Durban Rd	1		
Total	15	1	6
1 Sherriff Rd	1		
3 Sherriff Rd		1	
5 Sherriff Rd	1		
7 Sherriff Rd			1
9 Sherriff Rd	1		
11 Sherriff Rd		1	
Total	3	2	1
1 Old Gembrook Rd	1		
3 Old Gembrook Rd	1		
4 Old Gembrook Rd	1		
5 Old Gembrook Rd			1
6 Old Gembrook Rd	1		
7 Old Gembrook Rd			1
8 Old Gembrook Rd	1		
9 Old Gembrook Rd	1		
10 Old Gembrook Rd	1		
11 Old Gembrook Rd	1		
12 Old Gembrook Rd	1		
13 Old Gembrook Rd	1		
14 Old Gembrook Rd			1

22

6


15 Old Gembrook Rd			1
16 Old Gembrook Rd	1		
17 Old Gembrook Rd			1
18 Old Gembrook Rd	1		
19 Old Gembrook Rd	1		
20 Old Gembrook Rd	1		
22 Old Gembrook Rd	1		
24 Old Gembrook Rd	1		
26 Old Gembrook Rd			1
28 Old Gembrook Rd		1	
30 Old Gembrook Rd		1	
32 Old Gembrook Rd			1
34 Old Gembrook Rd			1
31 Emerald Lake Rd			1
Total	16	2	9

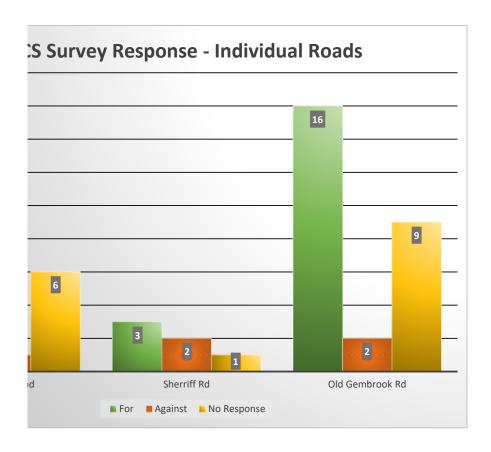
27

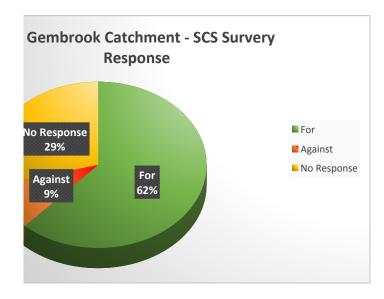
55 55

339

Overall Total 34 5 16







Confidential: for Councillors only

Minutes - consideration of submissions to Old Gembrook Catchment Special Charge Scheme

Meeting:	Old Gembrook Catchment	Date	Friday, 1 April 2022				
Chair	Dan Hammond	Location	Online				
Minute taker	Donna Bird	Start	2pm End: 2.30pm		2.30pm		
Participants	Peter Benazic, Cr Jeff Springfield, Dan Hammond, Nicole Alvares, Donna Bird						
Apologies	,						
Meeting outcome statement	Local Government Act 1989 Section 223 hearing to consider submissions for Old Gembrook Road Emerald Special Charge Scheme. (Note full copies of submissions together with a summary distributed to all participants)						

Item	Subject/submitter	Summary	Officer comments	Committee recommendation
1.	Review scheme	The existing road construction plans show the road ending at the boundary of 11 Sherriff Road	As approximately 25 trees would need to be removed to continue the road to cover the frontage of No. 11 Sherriff Road, and arborist reports states trees are structurally sound, Council should retain the original scope of works for this project.	That Council provide a narrow above grade driveway connection to service the property.
2.	Review apportionment, Council contribution and plan of submitters	The owners of No. 11 Sherriff Road have been asked to contribute a 0.5 benefit unit (\$3500)	Whilst the owners of No. 11 Sherriff Road will still benefit from the road being sealed, as Council are not sealing the full frontage a half benefit unit should still be charged.	As per officer comments
3.	Linda and Greg Webb	The owners of No. 11 Sherriff Road would like the construction to continue to cover the full frontage of his property	There is a significant vegetation overlay and as there would be approximately 25 trees that would need to be removed	That Council provide a narrow above grade driveway connection to service the property.

			original scope of works should be maintained	
4.	James and Glenda Jackman	Concerned about providing car parking for Worrell Reserve users	Plans have been updated confirming that parking will not be provided and trees will not be removed	As per officer comments
5.				
6.				
7.	Committee's recommendation to Council	 That Council proceed to declare a special charge scheme for the construction of Durban Road, Old Gembrook Road and Sherriff Road Emerald The submitters be advised accordingly, and the recommendations made with respect to their submissions Council proceed to prepare details design plans for the construction of Durban Road, Old Gembrook Road and Sherriff Road Emerald 		